

ALLOTMENT AUDIT 2009







Development Planning-Bridgend County Borough Council, Civic Offices Angel Street, Bridgend, CF31 4WB Telephone: 01656 643165

Contents

Introduction.	1. Page
Sub-area population plan.	3.
Llynfi Valley allotment sites.	5.
Garw Valley allotment sites.	19.
Ogmore Valley allotment sites.	25.
Valley Gateway allotment sites.	34.
Pencoed allotment sites.	42.
Bridgend allotment sites.	47.
Porthcawl allotment sites.	58.
Pyle/Kenfig/Cornelly allotment sites.	66.
Llynfi Valley abandoned/potential allotment sites.	74
Garw Valley abandoned/potential allotment sites.	78.
Ogmore Valley abandoned/potential allotment sites.	81.
Valley Gateway abandoned/potential allotment sites.	84.
Bridgend abandoned/potential allotment sites.	87.
Pyle/Kenfig/Cornelly abandoned allotment sites.	89

<u>Introduction</u>

1. Background

1.1 In the past decade, with increased emphasis on sustainable living, the demand for allotments has increased rapidly with the recognition of their unique capacity to provide multi-functional benefits to the communities within which they serve. Allotments provide open space in the urban environment for moderate exercise, relaxation, and the production of fresh fruit and vegetables. They also provide community, health and social benefits, encouraging interaction between users of all ages, providing the opportunity to teach and learn, and enhancing local biodiversity.

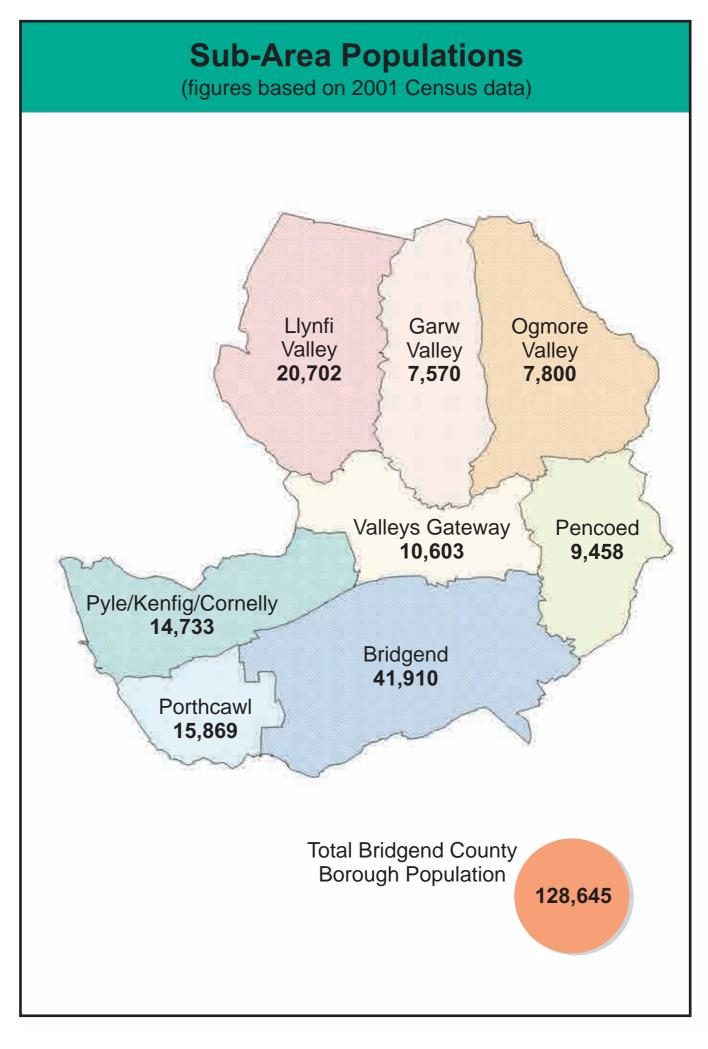
2. Policy Context

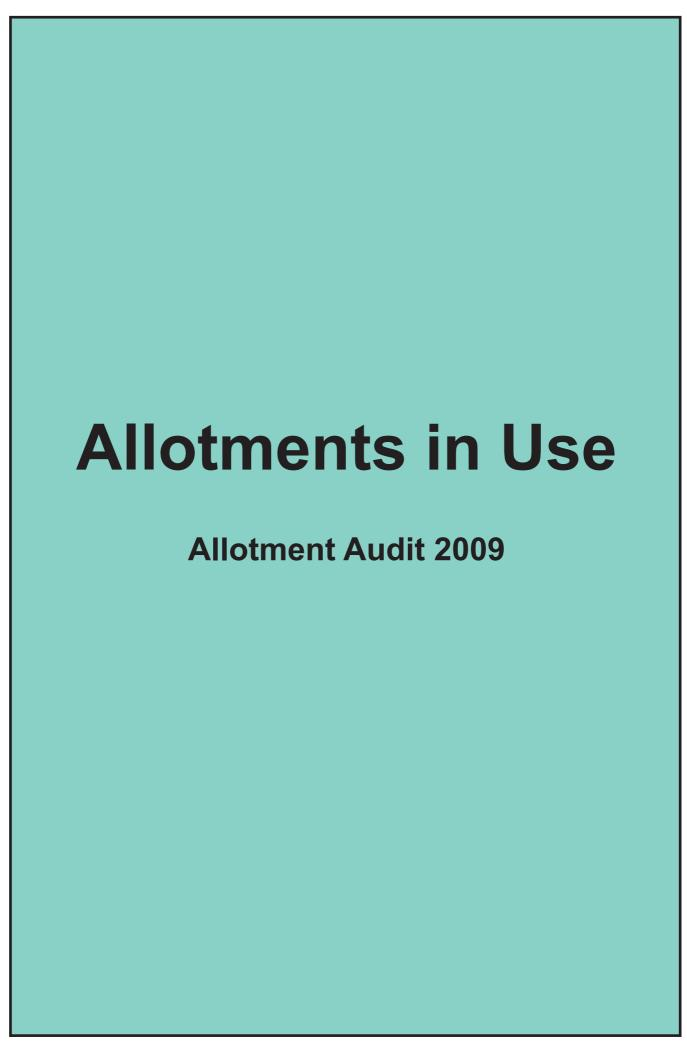
- 2.1 Planning Policy Wales (PPW) sets out the land-use Policies and objectives of the Welsh Assembly Government and requires local planning authorities to provide a framework for well-located sport, recreation and leisure facilities which should be sensitive to the needs of users, attractive, well designed, well maintained and accessible to all.
- 2.2 PPW Technical Advice Notes 16: Sport, Recreation and Open Space advises that this objective can best be achieved by undertaking local assessments of need and audits of existing open space provision which includes allotments.
- 2.3. This document is therefore an 'audit' of 'allotment' provision across the County Borough. Sites have been identified on the basis that they are currently in use for allotment purposes. It represents an important element of an overall Open Space Assessment that will inform recreation policies in the Bridgend Local Development Plan (LDP). The document will also be used to inform a future Allotment Strategy of the Council, which will aim to provide strategic guidance for the management, administration and promotion of existing allotments and the potential development of future sites.

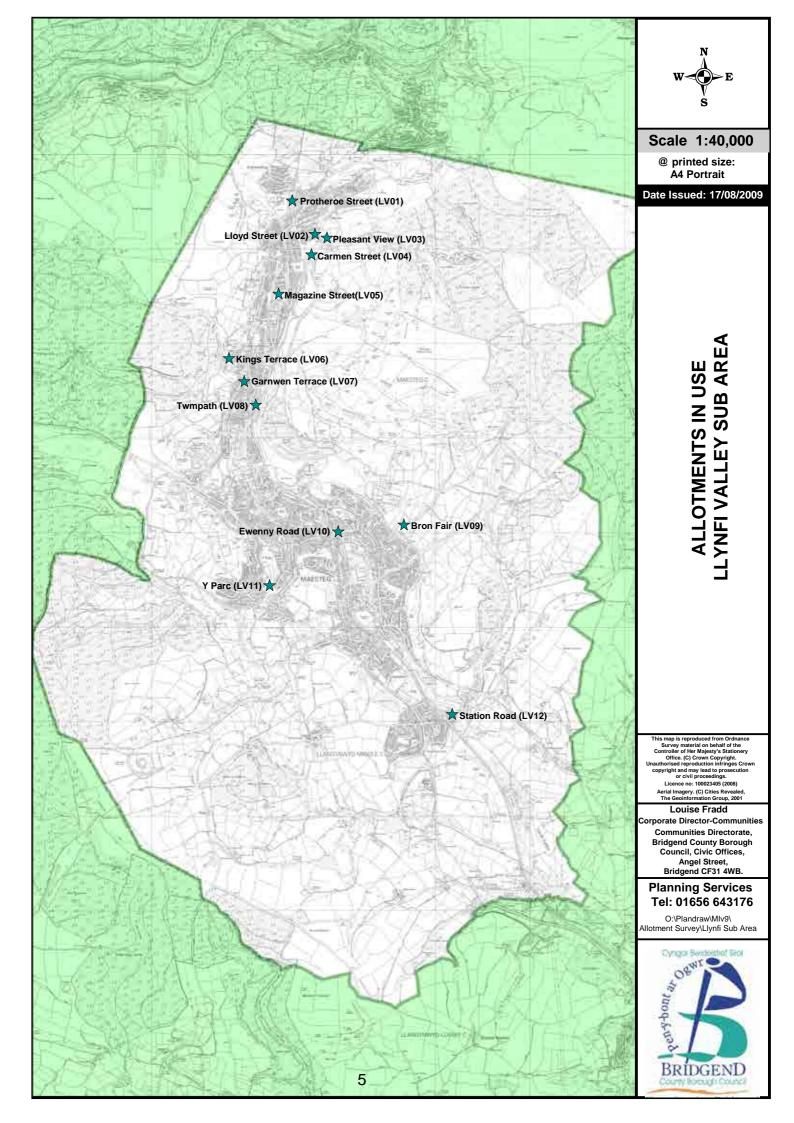
3. <u>Assessment Methodology</u>

3.1 In terms of assessing the adequacy of provision, there is no recognised quantitative standard for allotment provision, although the publication "Growing in the Community Good Practice Guide" recommends that a useful measure is 15 plots per 1000 households. However, the National Society of Allotments and Leisure Gardeners (NSALG) suggests a national standard of 20 allotments per 1000 households. The higher (NSALG) standard equates to approximately 0.2 hectares of allotments per 1000 population, based on an average plot size of 250m² and an average household size of 2.38. This standard of 0.2 hectares per 1000 population has been used as a bench mark, and


- provision across the County Borough of Bridgend is assessed on a sub-area basis, which is illustrated on the map overleaf.
- 3.2. For the purpose of this document an 'allotment' is defined as having at least 6 plots. Given the average plot size is approximately 250m² only those allotments that are 0.15 hectares or above have been surveyed and included in the assessment. When a site of less than 0.15 hectares has the status of being statutory, this has also been included.
- 3.3. Over the years many allotments have been abandoned; however, it is recognised that they could be reinstated and / or act as extensions to existing allotment sites. Although not a part of the overall assessment of provision, Appendix A identifies a number of sites that could offer the opportunity to supplement provision in the future, if there is the identified level of demand and if resources permit. These additional sites have also been identified on a sub-area basis.







Llynfi Valley Sub-Area								
Allotment ID	Allotment Name	Population	Area (Ha)					
LV01	Protheroe Street		0.198					
LV02	Lloyd Street		0.115					
LV03	Pleasant View		0.638					
LV04	Carmen Street		0.524					
LV05	Magazine Street		0.640					
LV06	Kings Terrace		0.290					
LV07	Garnwen Terrace		0.108					
LV08	Twmpath		0.182					
LV09	Bron Fair		1.457					
LV10	Ewenny Road		0.706					
LV11	Y Parc		0.883					
LV12	Station Road		0.253					
Totals		20,702	5.99					





Protheroe Street Allotments

Sub Area			Llynfi Va	lley	ID No.	LV01
Address	F	rotheroe S	treet, Caera	u, Ma	esteg, Bri	dgend. CF34 0YN
Description	n/Usage	V	/egetable Pl	ots	Status	Other
Grid E	² 85488	Grid N	194496	Dat	e visited	14/07/2009
Area	0.198Ha	Operatio	nal Yes	Ow	nership	Private





Lloyd Street Allotments

ID No.		LV02 Su	b Area	Llynfi Valley				
Address Lloyd Street, Caerau, Maesteg, Bridgend. CF34 0RA								
Description	scription/Usage Vegetable Plots					Other		
Date visit	ted	13/07/2009	Grid E	² 85729	Grid N	¹94160		
Ownersh	ip	Private	Area	0.115Ha	Operatio	nal Yes		





Pleasant View Allotments

Sub Area	ı		L	₋lynfi Va	lley	ID No.	LV03
Address Pleasant View (land to East of), Caerau, Maesteg. CF34 0RD							
Description	on/Usage	Not Known			Status	Other	
Grid E	² 85848	Grid N	,	194108	Dat	e visited	14/07/2009
Area	0.638Ha	Operatio	nal	Yes	Ow	nership	Private





Carmen Street Allotments

ID No.	ID No. LV04 Sub Area Llynfi Valley							
Address Carmen Street (land east of), Caerau, Maesteg. CF34 0RL								
Description	Description/Usage Not Known Status Oth							
Date visite	ed 1	4/07/2009	Grid E	² 85634	Grid N	193937		
Ownership)	Private	Area	0.524Ha	Operation	nal Yes		





Magazine Street Allotments

Sub Area	ı		Llynfi Va	lley ID No.	LV05		
Address Magazine Street, Caerau, Maesteg. CF34 0TG							
Descripti	on/Usage	V	egetable Pl	ots Status	Temporary		
Grid E	² 85345	Grid N	¹93510	Date visited	14/07/2009		
Area	0.640Ha	Operation	al Yes	Ownership	Council		





Kings Terrace Allotments

ID No.	LV06 Sub Area Llynfi Valley							
Address Kings Terrace, Nantyffyllon, Maesteg. CF34 0HD								
Description/Usage	Veg	getable Plots	Status	Other				
Date visited	13/07/2009 Grid E	² 84820	Grid N	192831				
Ownership	Private Area	0.290Ha	Operation	al Yes				





Garnwen Terrace Allotments

Sub Area	ı		Llynfi Va	lley	ID No.	LV07	
Address Garnwen Terrace, Nantyffyllon, Maesteg. CF34 0EY							
Description	ription/Usage Vegetable Plots Status Otl				Other		
Grid E	² 84962	Grid N	192590	Dat	e visited	14/07/2009	
Area	0.108Ha	Operationa	I Yes	Owi	nership	Private	





Twmpath Allotments

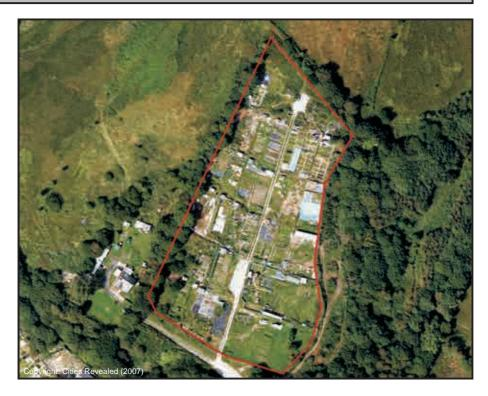
ID No.	LV08 Sub Area	LV08 Sub Area Llynfi Valley					
Address High Street, Nantyffyllon, Maesteg. CF34 0BT							
Description/Usag	Description/Usage Vegetable Plots S						
Date visited	13/07/2009 Grid E	² 85104	Grid N	192343			
Ownership	Council Area	0.182Ha	Operatio	nal Yes			





Bron Fair Allotments

Sub Area	a l		Llynfi Va	lley	ID No.	LV09	
Address Cwmdu Road, Garth, Maesteg. CF34 0EX							
Descripti	on/Usage	Ve	egetable P	lots	Status	Statutory	
Grid E	² 86658	Grid N	¹91089	Dat	e visited	14/07/2009	
Area	1.457Ha	Operationa	al Yes	Owi	nership	Council	





Ewenny Road Allotments

ID No.	LV10 Sub Area Llynfi Valley						
Address Ewenny Road, Maesteg. CF34 9TR							
Description/Usage	Veg	etable Plots	Status	Other			
Date visited	10/07/2009 Grid E	² 85972	Grid N	¹91005			
Ownership	Private Area	0.706Ha	Operation	nal Yes			

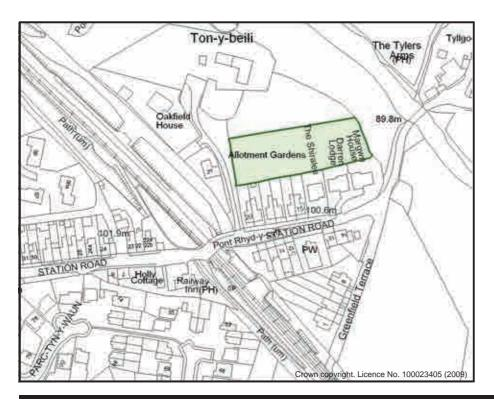




Y Parc Allotments

Sub Area	ı		Llynfi Va	lley	ID No.	LV11	
Address Fairfield Avenue, Y Parc, Maesteg. CF34 9LP							
Descripti	on/Usage	V	egetable P	lots	Status	Other	
Grid E	² 85239	Grid N	190420	Date	e visited	10/07/2009	
Area	0.883Ha	Operation	al Yes	Owr	nership	Private	

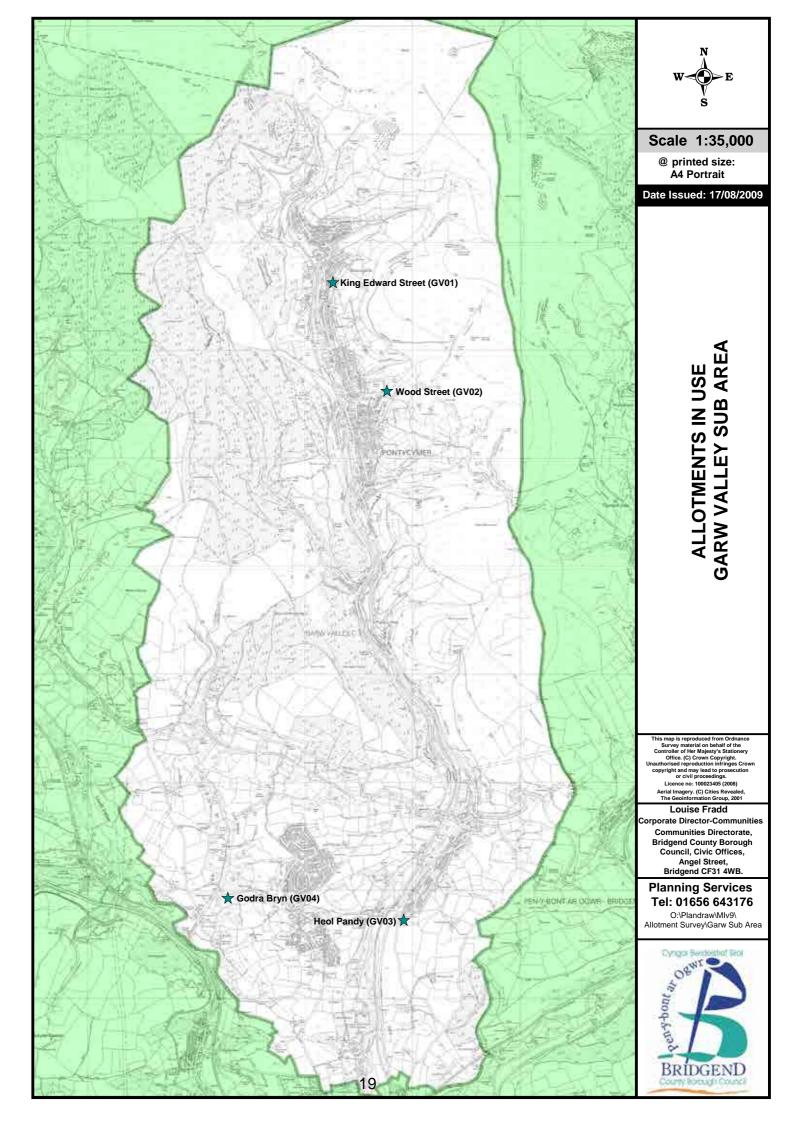




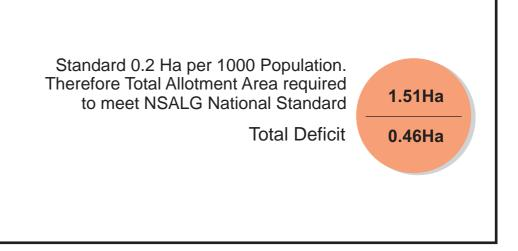
Station Road Allotments

ID No.	LV12 Sub Area		L	lynfi Valley				
Address	Address Station Road, Pontrhydycyff, Maesteg. CF34 9TF							
Description/Usag	ge Ve	getable Plots	Status	Other				
Date visited	13/07/2009 Grid E	² 87176	Grid N	189068				
Ownership	Council Area	0.253Ha	Operation	nal Yes				





Garw Valley Sub-Area							
Allotment ID	Allotment Name	Population	Area (Ha)				
GV01	King Edward Street		0.349				
GV02	Wood Street		0.453				
GV03	Heol Pandy		0.113				
GV04	Godra Bryn		0.135				
Totals		7,570	1.05				





King Edward Street Allotments

Sub Area	ı		Ga	arw Va	lley	ID No.	GV01
Address King Edward Street (rear of), Blaengarw, Bridgend. CF32 8NG							
Descripti	on/Usage	Vegetab	le Plo	ts/Pou	ltry [Status	Other
Grid E	² 90256	Grid N	¹ 9	2582	Date	e visited	09/07/2009
Area	0.349Ha	Operation	nal	Yes	Owr	nership	Private

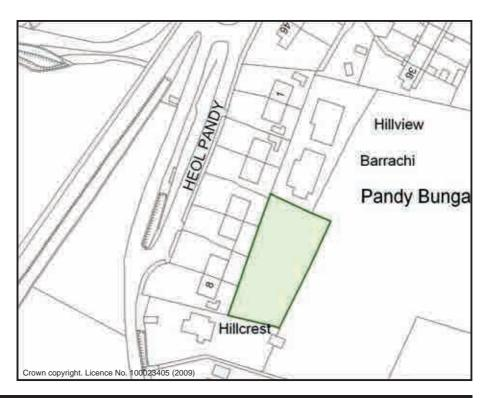




Wood Street Allotments


ID No.		GV02 Sub Area Garw Valley						
Address	Address Wood Street, Pontycymmer, Bridgend. CF32 8H							
Descriptio	n/Usage	n/Usage Vegetable Plots Status Other						
Date visite	Date visited 09/07/2009 Grid E 290772 Grid N 191614							
Ownership	p 90	0% Private	Area	0.453Ha	Operation	nal Yes		

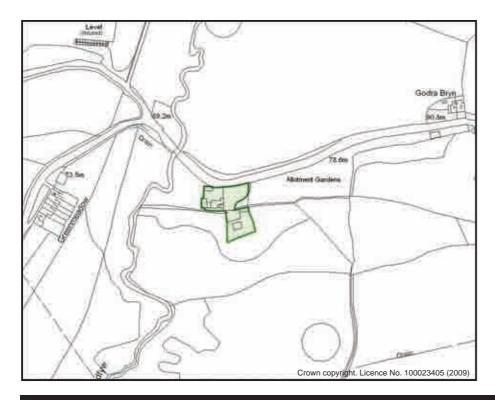




Heol Pandy Allotments

Sub Area	1		Garw Va	lley ID No.	GV03		
Address Heol Pandy (rear of), Llangeinor, Bridgend. CF32 8RB							
Descripti	on/Usage	on/Usage Vegetable Plots Status Other					
Grid E	² 90916	Grid N	¹86731	Date visited	09/07/2009		
Area	0.113Ha	Operation	al Yes	Ownership	Private		

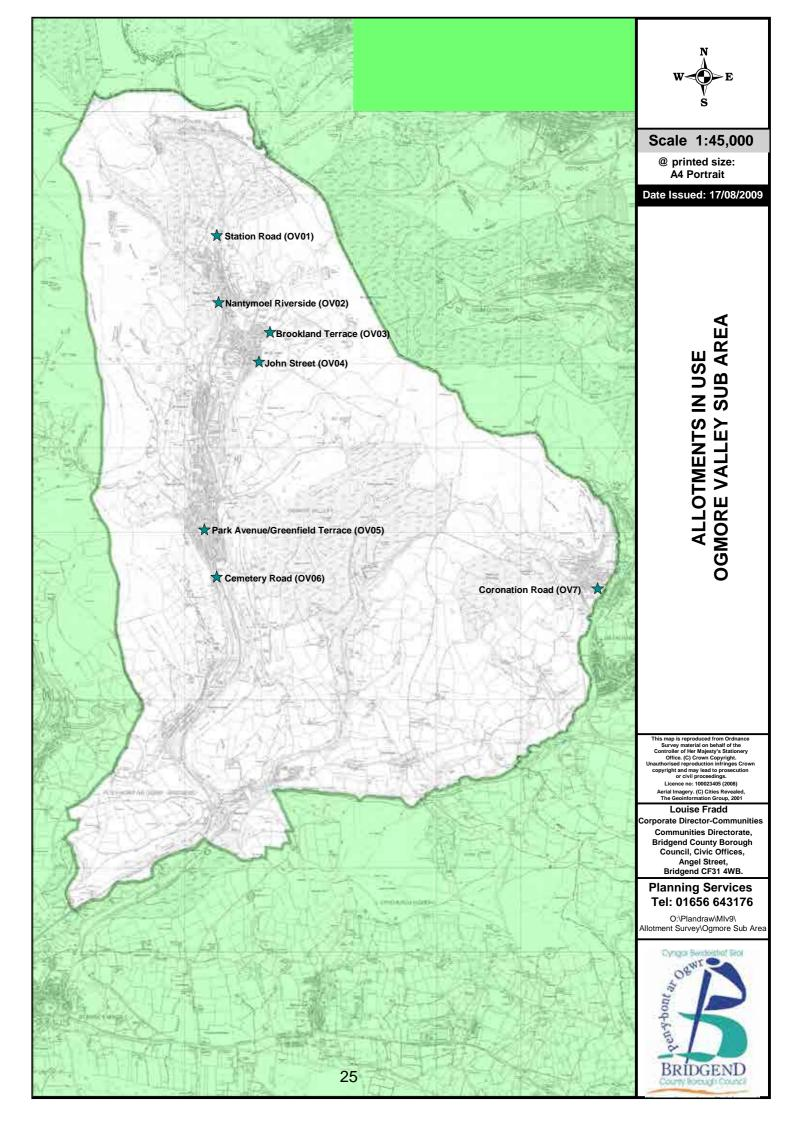





Godra Bryn Allotments

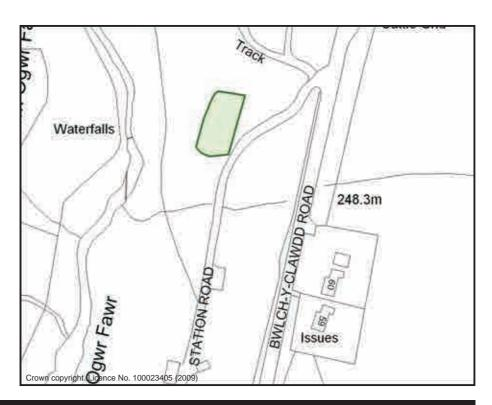
ID No.		GV04 Sub Area Garw Valley						
Address	dress Godra Bryn, Bettws, Bridgend. CF32 8TU							
Description	otion/Usage Poultry Status Other							
Date visited	isited 09/07/2009 Grid E ² 89294 Grid N ¹ 86923							
Ownership		Private	Area	0.135Ha	Operation	nal Yes		





Ogmore Valley Sub-Area								
Allotment ID	Allotment Name	Population	Area (Ha)					
OV01	Station Road		0.042					
OV02	Nantymoel Riverside		0.135					
OV03	Brookland Terrace		0.114					
OV04	John Street		0.446					
Ov05	Park Avenue/Greenfield Terrace		0.156					
OV06	Cemetery Road		0.604					
Ov07	Coronation Road		0.211					
Totals		7,800	1.708					

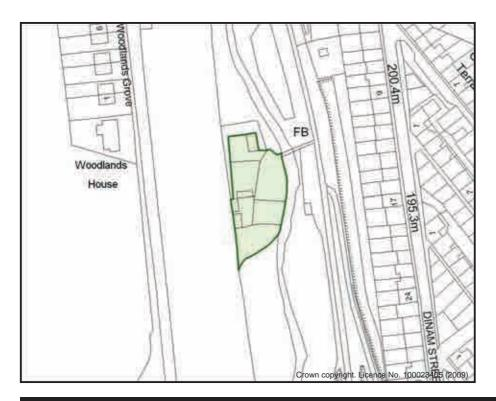




Station Road Allotments

Sub Area		Ogmore Valley ID No. OV01						
Address Station Road, Nantymoel, Bridgend. CF32 7RD								
Description	on/Usage		Veg	etable P	lots	Status.	Other	
Grid E	² 93375	Grid N		193529	Dat	e visited	30/06/2009	
Area	0.042Ha	Operatio	Operational Yes Ownership Private					





Nantymoel Riverside Allotments

ID No.	OV02 Sub Area Ogmore Valley							
Address	Address Dinam Street (rear of), Bridgend. CF32 7PU							
Description/	ion/Usage Poultry/Vegetable Plots Status Other							
Date visited	visited 30/06/2009 Grid E ² 93409 Grid N ¹ 92721							
Ownership		Council	Area	0.135Ha	Operation	nal Yes		





Brookland Terrace Allotments

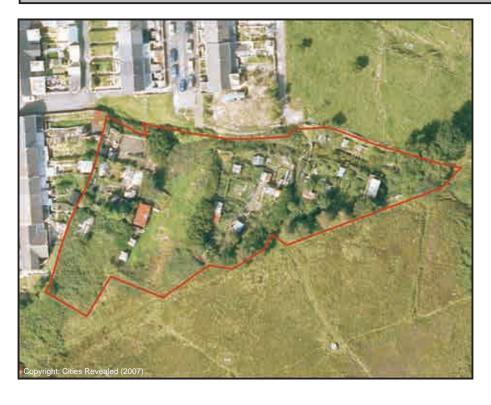
Sub Area	ı		Ogmore	Valley	ID No.	Ov03	
Address Brookland Terrace, Pricetown, Nantymoel, Bridgend. CF32 7SY							
Description	on/Usage		Р	oultry	Status	Other	
Grid E	² 94013	Grid N	¹9237	6 Da	te visited	30/06/2009	
Area	0.115Ha	Operatio	nal Ye	s Ow	nership	Private	

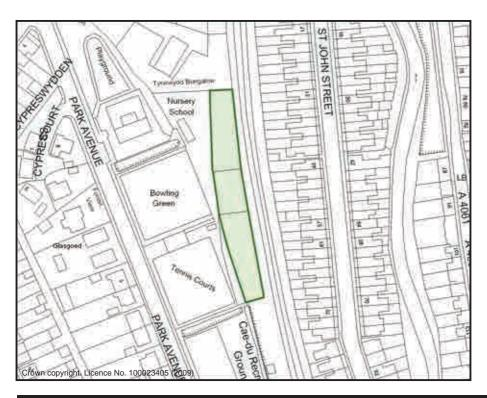




John Street Allotments

ID No.	Ov04 Sub Area Ogmore Valley							
Address John Street, Pricetown, Nantymoel, Bridgend. CF32 7SU								
Description/	Usage		Vege	etable Plots	Status	Other		
Date visited	ate visited 30/06/2009 Grid E ² 93902 Grid N ¹ 92010							
Ownership		Council	Area	0.446Ha	Operation	nal Yes		





Park Avenue & Greenfield Terrace Allotments


ID No. Ov05 Sub Area				Ogmore Valley				
Address Park Avenue (rear of), Ogmore Vale, Bridgend. CF32 7DH								
Description/Usage		Poultry/Vegetable Plots			Status	Temporary		
Date visite	d 3	0/06/2009	Grid E	² 93217	Grid N	190059		
Ownership)	Council	Area	0.156Ha	Operatio	nal Yes		





Cemetery Road Allotments

Sub Area			Ogmore Val	lley	ID No.	Ov06
Address Cemetery Road, Ogmore Vale Bridgend. CF32 7HT						
Description	on/Usage	Vegetable Plots Sta			Status	Other
Grid E	² 93381	Grid N	¹ 89457	Date	e visited	30/06/2009
Area	0.604Ha	Operation	nal Yes	Owr	nership	Private

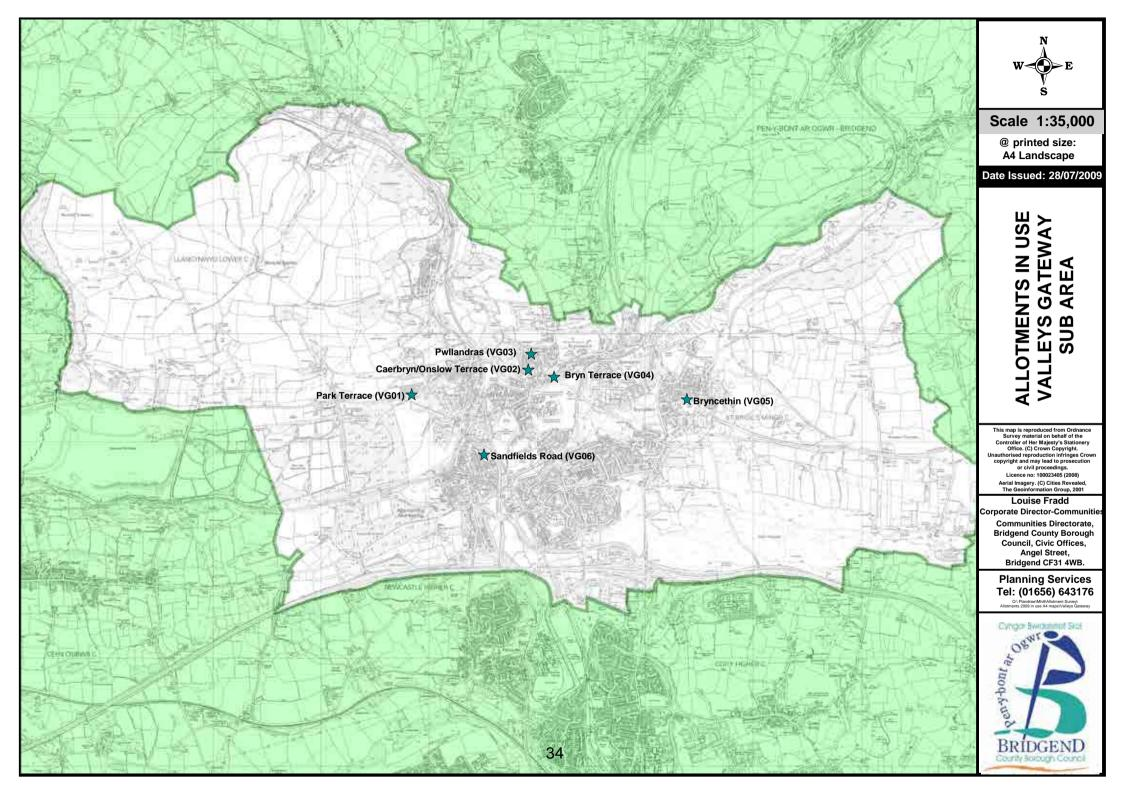




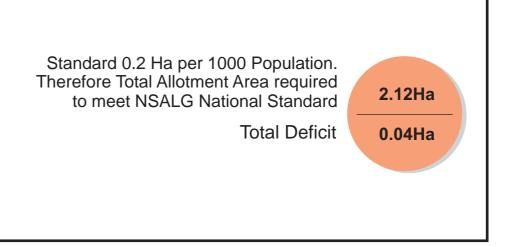
Coronation Road Allotments

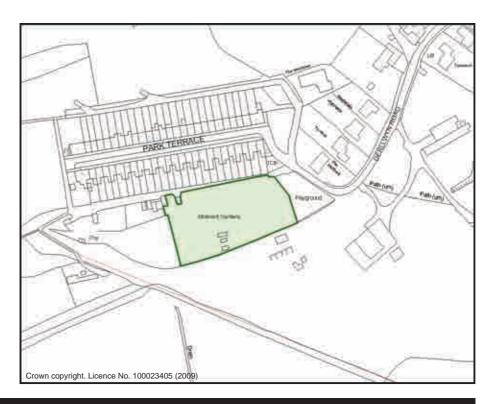
ID No. Ov07 Sub Area Ogmore Valley							
Address Coronation Road, Evanstown, Gilfach Goch, Porth. CF39 8RE							
Description/Usage			Vegetable Plots			Statutory	
Date visite	d C	9/07/2009	Grid E	² 97916	Grid N	¹89376	
Ownership		Council	Area	0.211Ha	Operation	nal Yes	





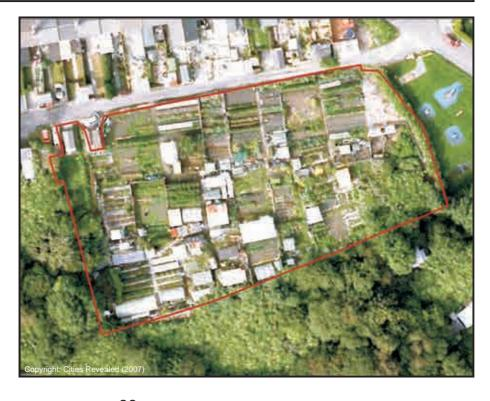
	Valleys Gateway Su	ıb-Area	
Allotment ID	Allotment Name	Population	Area (Ha)
VG01	Park Terrace		0.430
VG02	Caerbryn/Onslow Terrace		0.108
VG03	Pwllandras		0.202
VG04	Bryn Terrace		0.389
VG05	Bryncethin		0.245
VG06	Sandfields Road		0.704
Totals		10,603	2.08

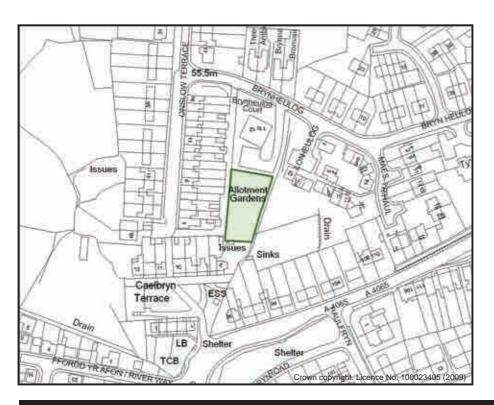




Park Terrace Allotments

Sub Area		Valle	ys Gatev	vay ID No.	VG01	
Address	Park Terrace, Tondu, Bridgend. CF32 9HE					
Description	on/Usage	Vegetable Plots Status Othe				
Grid E	²88861	Grid N	184427	Date visited	15/07/2009	
Area	0.430Ha	Operational	Yes	Ownership	Private	

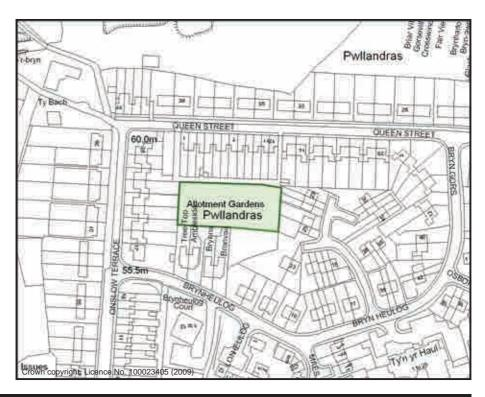




Caerbryn/Onslow Terrace Allotments

ID No.	No. VG02 Sub Area Valleys Gateway						
Address Onslow Terrace (rear of), Brynmenyn, Bridgend. CF32 9HW							
Description/Usage			Veg	etable Plots	Status	Statutory	
Date visited	1 1	5/07/2009	Grid E	² 89928	Grid N	¹ 84660	
Ownership		Private	Area	0.108Ha	Operation	nal Yes	

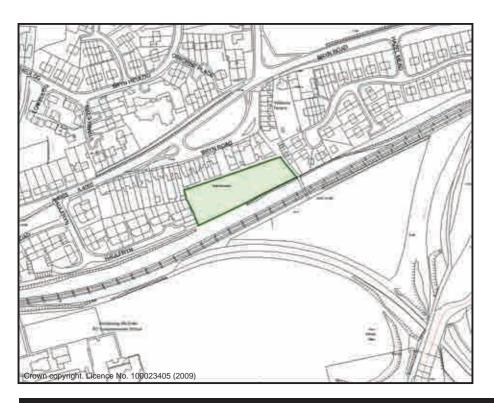




Pwllandras Allotments

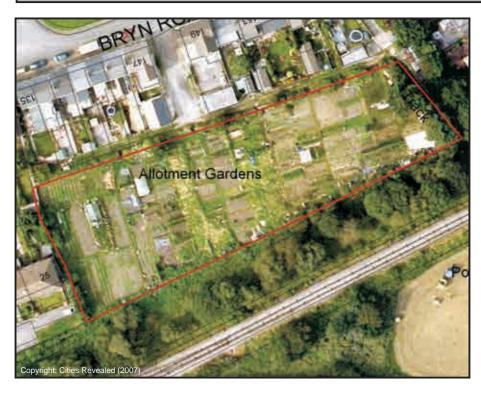
Sub Area		V	alleys Gate	way ID No.	VG03	
Address Queen Street, Brynmenyn, Bridgend. CF32 9HS						
Description	on/Usage	Vege	etable Plots	Status	Statutory	
Grid E	²89961	Grid N	¹84793	Date visited	15/07/2009	
Area	0.202Ha	Operation	nal Yes	Ownership	Private	

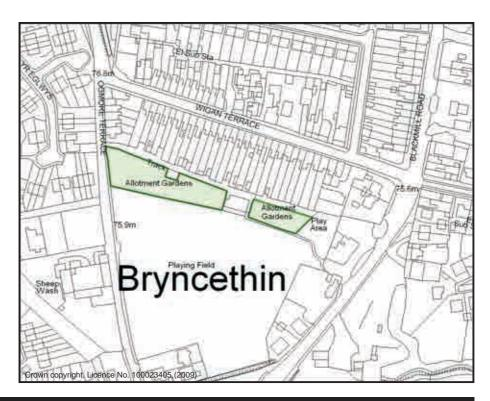




Bryn Terrace Allotments

ID No.	VG04 Sub Area		Valley	s Gateway		
Address	Address Bryn Terrace, Brynmenyn, Bridgend. CF32 9LU					
Description/Usage	Ve	egetable Plots	Status	Other		
Date visited	15/07/2009 Grid E	² 90182	Grid N	184599		
Ownership	Private Area	0.389Ha	Operation	nal Yes		





Bryncethin Allotments


Sub Area	1	V	alleys Gate	way ID No.	VG05	
Address Wigan Terrace (rear of), Bryncethin, Bridgend. CF32 9YE						
Descripti	on/Usage	V	/egetable Pl	ots Status	Statutory	
Grid E	² 91377	Grid N	¹ 84400	Date visited	15/07/2009	
Area	0.245Ha	Operation	nal Yes	Ownership	Council	

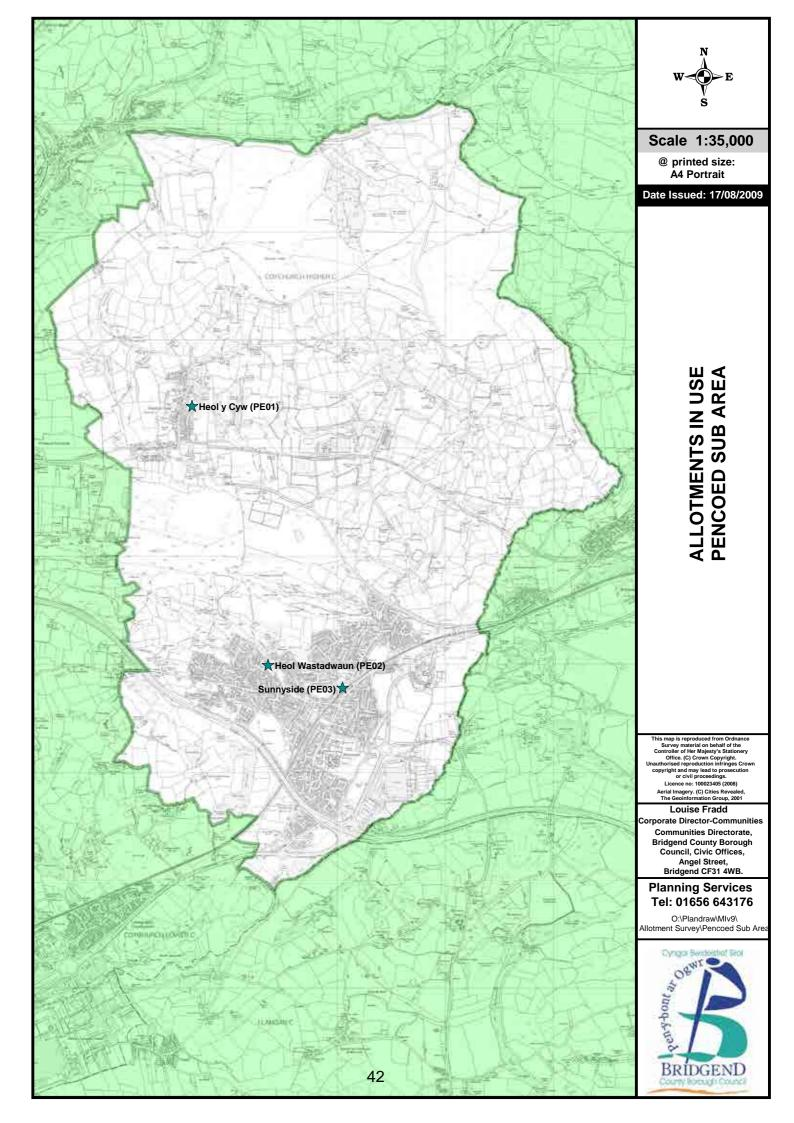




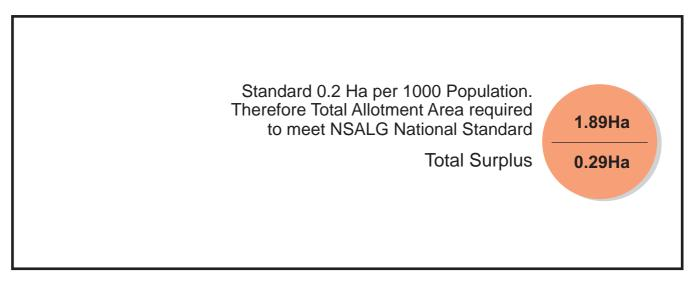
Sandfields Road Allotments

ID No.	ID No. VG06 Sub Area Valleys Gateway						
Address Sandfields Road (rear of), Aberkenfig, Bridgend. CF32 9RB							
Description/Usage			Veg	etable Plots	Status	Other	
Date visite	ed 1	5/07/2009	Grid E	² 89528	Grid N	183873	
Ownership)	Private	Area	0.704Ha	Operation	nal Yes	






Pencoed Sub-Area						
Allotment ID	Allotment Name	Population	Area (Ha)			
PE01	Heol y Cyw		0.729			
PE02	Heol Wastadwaun		0.991			
PE03	Sunnyside		0.466			
Totals		9,458	2.18			





Heol y Cyw Allotments

Sub Area	1		Pend	oed	ID No.	PE01
Address High Street (rear of), Heol y Cyw, Bridgend. CF35 6HY						
Descripti	on/Usage	Vegetabl	le Plots/Po	ultry	Status	Statutory
Grid E	²94649	Grid N	¹84403	Dat	e visited	16/07/2009
Area	0.729Ha	Operation	nal Yes	Owi	nership	Council





Heol Wastadwaun Allotments

ID No.		PE02 Su	b Area			Pencoed
Address Heol Wastadwaun, Pencoed, Bridgend. CF35 6UY						
Description/Usage			Veg	etable Plots	Status	Other
Date visited 16/07/2009 Grid E 295341 Grid N 182016					¹ 82016	
Ownership	Coity Cor	nmon Gwalias	Area	0.991Ha	Operation	nal Yes



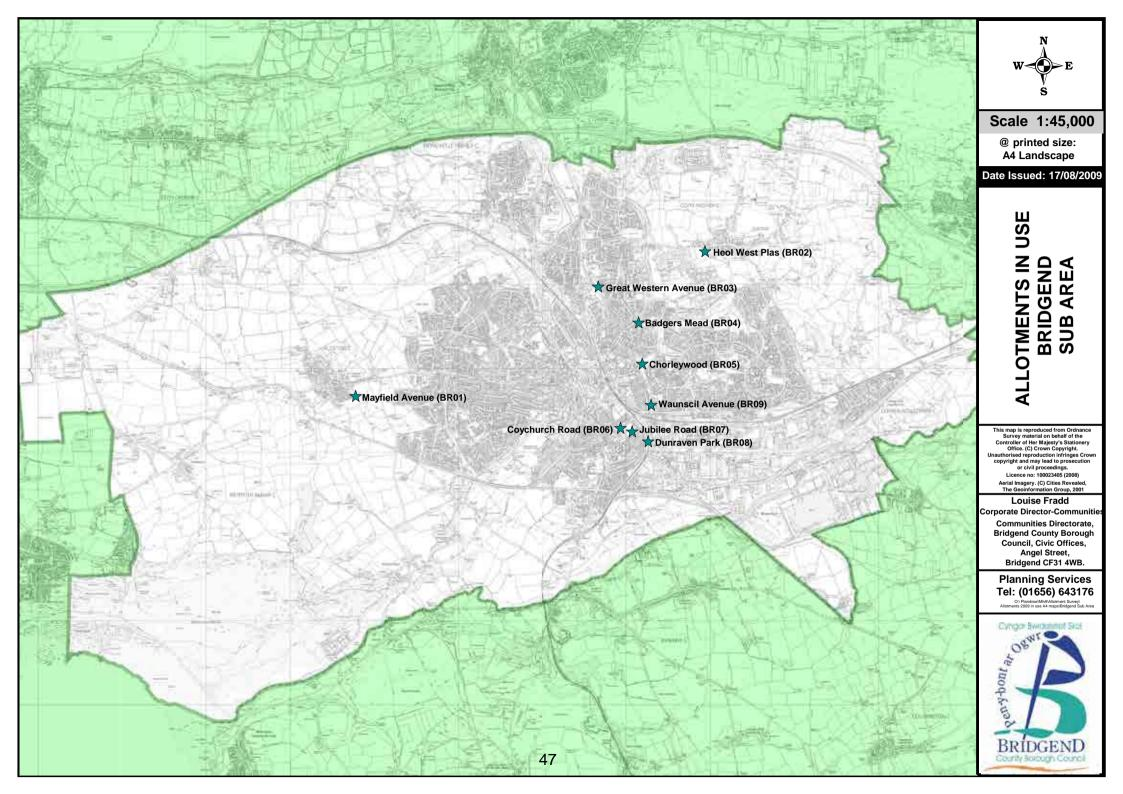


Sunnyside Allotments

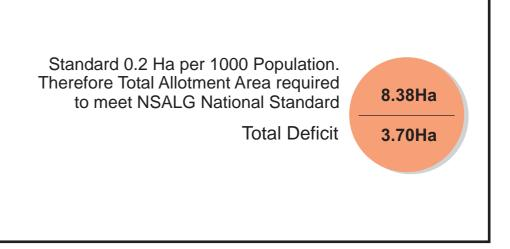
Sub Area		Pencoed ID No.				PE03	
Address Hendre Road Relief Road, Pencoed, Bridgend. CF35 5PY							
Description	on/Usage				Status	Statutory	
Grid E	² 96068	Grid N	¹ 81777	Dat	e visited	16/07/2009	
Area	0.466Ha	Operatio	nal Yes	Ow	nership	Council	

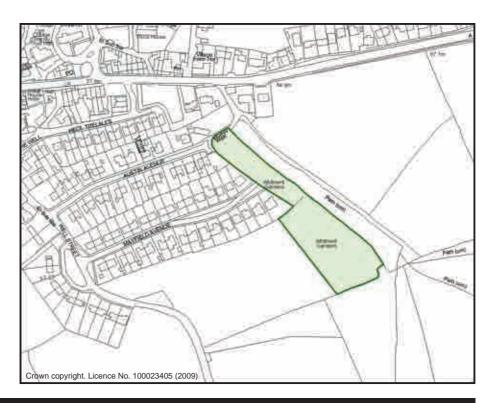
Vegetable Plots





	Bridgend Sub-A	rea	
Allotment ID	Allotment Name	Population	Area (Ha)
BR01	Mayfield Avenue		0.895
BR02	Heol West Plas		0.813
BR03	Great Western Avenue		1.047
BR04	Badgers Brook		0.388
BR05	Chorleywood		0.274
BR06	Coychurch Road		0.178
BR07	Jubilee Road		0.314
Br08	Dunraven Park		0.309
BR09	Waunscil Avenue		0.468
Totals		41,910	4.68

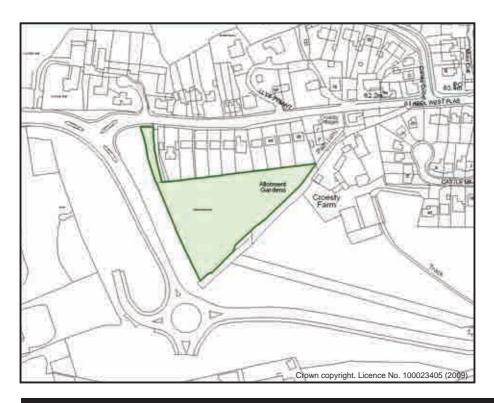




Mayfield Avenue Allotments

Sub Area	1	Bridgend ID No. BR01					
Address Mayfield Avenue, Laleston, Bridgend. CF32 0LH							
Descripti	on/Usage	n/Usage Vegetable Plots Status Other					
Grid E	² 87785	Grid N 179661 Date visited 15/07/2009					
Area	0.895Ha	Operationa	al Yes	Owi	nership	Private	





Heol West Plas Allotments

ID No.	BR02 Sub	Area			Bridgend	
Address Heol West Plas, Coity, Bridgend. CF35 6BA						
Description/Usag	ption/Usage Vegetable Plots Status Other					
Date visited	ed 16/07/2009 Grid E ² 91974 Grid N ¹ 81376					
Ownership	Private	Area	0.813Ha	Operatio	nal Yes	

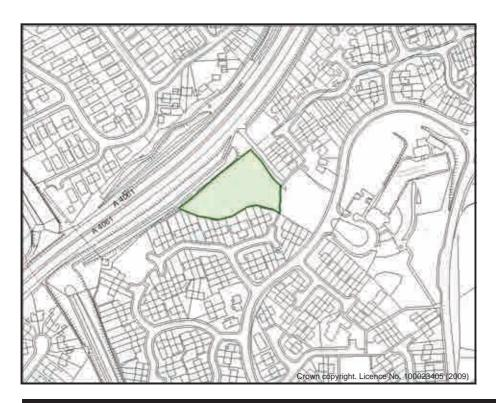




Great Western Avenue Allotments

Sub Area			Bridge	end	ID No.	BR03
Address		Coity Road, Bridgend. CF31 1NG				
Descriptio	n/Usage	n/Usage Vegetable Plots Status Statutory				
Grid E	² 90704	90704 Grid N 180928 Date visited 16/07/2009				
Area	1.047Ha	Operation	nal Yes	Owr	nership	Council





Badgers Brook Allotments

ID No.	BR04	Sub Area			Bridgend		
Address	Address Meadow Rise, Brackla, Bridgend. CF31 2QR						
Description/Us	n/Usage Vegetable Plots Status Statutory						
Date visited	d 16/07/2009 Grid E ² 91150 Grid N ¹ 80533						
Ownership	Coun	cil Area	0.388Ha	Operation	nal Yes		





Chorleywood Allotments

Sub Area	1	Bridgend ID No. BR05				
Address Chorleywood Close, Brackla, Bridgend. CF31 2EU						
Descripti	on/Usage	n/Usage Vegetable Plots Status Statutory				
Grid E	²91222	222 Grid N ¹ 80017 Date visited 14/07/2009				
Area	0.274Ha	Operational	Yes	Ownership	Council	





Coychurch Road Allotments

ID No.	Е	R06 Sub	o Area			Bridgend	
Address	Coychurch Road, Bridgend. CF31 3AP						
Description/L	on/Usage Vegetable Plots Status Statutory						
Date visited	1 14/07/2009 Grid E ² 90949 Grid N ¹ 79278						
Ownership		Council	Area	0.178Ha	Operation	nal Yes	





Jubilee Road Allotments

Sub Area	1	Bridgend ID No. BR07					
Address		Jubilee Road, Bridgend. CF31 3DL					
Descripti	on/Usage	n/Usage Vegetable Plots Status Statutory					
Grid E	² 91083	Grid N 179227 Date visited 14/07/2009					
Area	0.314Ha	Operationa	l Yes	Ow	nership	Council	





Dunraven Business Park Allotments

ID No.		BR08 Su	b Area			Bridgend	
Address Dunraven Business Park, Coychurch Road, Bridgend. CF31 3BB							
Description	Description/Usage Vegetable Plots Status Statutory						
Date visited	Date visited 14/07/2009 Grid E 291278 Grid N 179122						
Ownership		Council	Area	0.309Ha	Operatio	nal Yes	

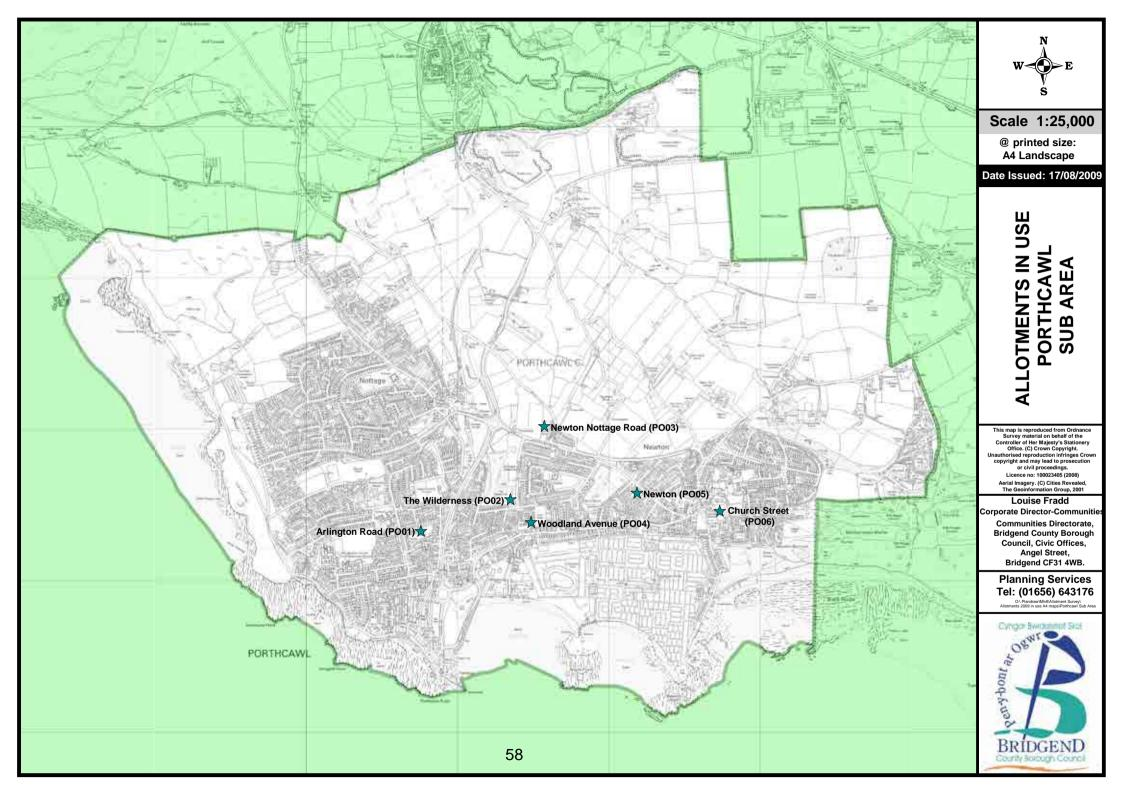





Waunscil Avenue Allotments

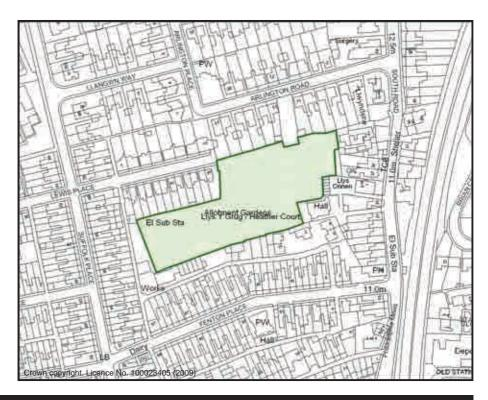
Sub Area	1		Bridge	end	ID No.	Br09
Address	ddress Waunscil Avenue,(rear of), Bridgend. CF31 3TY					
Descripti	on/Usage	n/Usage Statuto				Statutory
Grid E	² 91294	Grid N	¹79575	Date	e visited	14/07/2009
Area	0.468Ha	Operation	nal No	Owr	nership	Council





Porthcawl Sub-Area							
Allotment ID	Allotment Name	Population	Area (Ha)				
PO01	Arlington Road		0.896				
PO02	The Wilderness		0.315				
PO03	Newton Nottage Road		1.113				
PO04	Woodland Avenue		1.307				
PO05	Newton		0.054				
PO06	Church Street		0.687				
Totals		15,869	4.39				





Arlington Road Allotments

Sub Area	1	Porthcawl ID No. PO01					
Address Arlington Road (rear of), Porthcawl. CF36 3DF							
Descripti	on/Usage	n/Usage Vegetable Plots Status Other					
Grid E	² 81757	Grid N	¹ 77314	Date	e visited	15/07/2009	
Area	0.896Ha	Operational	Yes	Owr	nership	Private	





The Wilderness Allotments

ID No.		PO02 Su	b Area			Porthcawl	
Address Heol y Goedwig, Newton, Porthcawl. CF36 5HY							
Description/L	escription/Usage Vegetable Plots Status Statuto					Statutory	
Date visited	1	5/07/2009	Grid E	² 82359	Grid N	¹77530	
Ownership		Council	Area	0.315Ha	Operation	nal Yes	





Newton Nottage Road Allotments

Sub Area	ı	Porthcawl ID No. PO03					
Address Newton Nottage Road, Newton, Porthcawl. CF36 5EA							
Description	on/Usage Vegetable Plots Status. Temporar				Temporary		
Grid E	²82587	Grid N	¹78031	Dat	e visited	15/07/2009	
Area	1.113Ha	Operationa	I Yes	Ow	nership	Council	

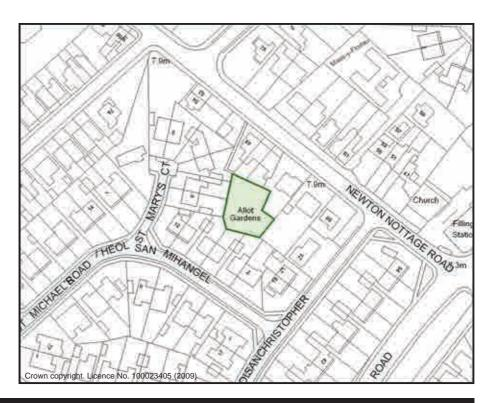




Woodland Avenue Allotments

ID No.		PO04 Su	b Area			Porthcawl
Address	Woodland Avenue, Newton, Porthcawl. CF36 5HR					
Description/Usage			Veg	etable Plots	Status	Other
Date visited	1	5/07/2009	Grid E	² 82548	Grid N	177423
Ownership		Private	Area	1.307Ha	Operatio	nal Yes

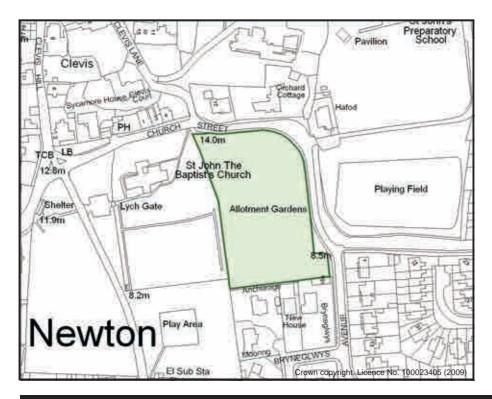




Newton Allotments

Sub Area	Porthcawl ID No. PO05					
Address	Newton Nottage Road, Porthcawl. CF36 5RP					
Descriptio	on/Usage Vegetable P			Status	Other	
Grid E	² 83215	Grid N	177568	Date visited	15/07/2009	
Area	0.054Ha	Operatio	nal Yes	Ownership	Private	

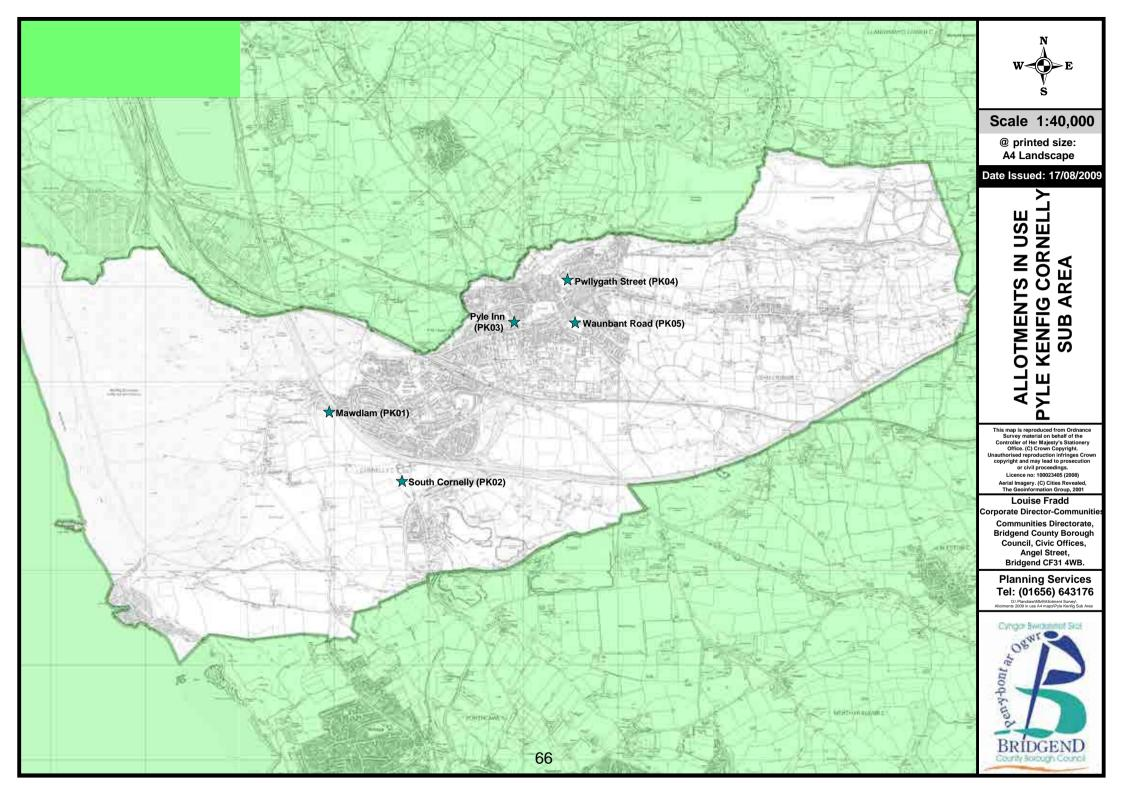





Church Street Allotments

ID No.	PO06 Sub Area			Porthcawl		
Address	Church	Street, Newton,	Porthcawl.	CF36 5NP		
Description/Usag	e V	Vegetable Plots Status				
Date visited	15/07/2009 Grid	E ² 83739	Grid N	¹77452		
Ownership	Private Area	0.687Ha	Operation	nal Yes		





Pyle/Kenfig/Cornelly Sub-Area						
Allotment ID	Allotment Name	Population	Area (Ha)			
PK01	Mawdlam		0.519			
PK02	South Cornelly		1.158			
PK03	Pyle Inn		0.529			
PK04	Pwllygath Street		0.638			
PK05	Waunbant Road		2.098			
Totals		14,733	4.96			





Mawdlam Allotments

Sub Area	1	Pyle Kenfig Cornelly ID No. PK01					
Address	Address Heol Las, Mawdlam, Bridgend. CF33 4PH						
Descripti	Description/Usage Vegetable Plots Status Statut					Statutory	
Grid E	² 80948	Grid N	Grid N 181681 Da			15/07/2009	
Area	0.519Ha	Operationa	I Yes	Ow	nership	Private	

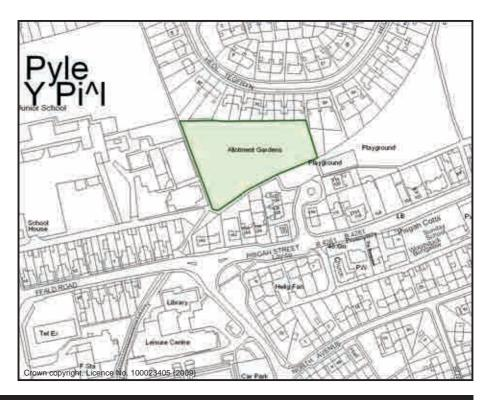




South Cornelly Allotments

ID No.	PK02 Sub Area		Pyle Kenf	ig Cornelly			
Address	Address Curwen Terrace, North Cornelly, Bridgend. CF33 4BP						
Description/Usage	Veg	etable Plots	Status	Other			
Date visited	15/07/2009 Grid E	² 81738	Grid N	¹ 80935			
Ownership	Private Area	1.158Ha	Operation	nal Yes			

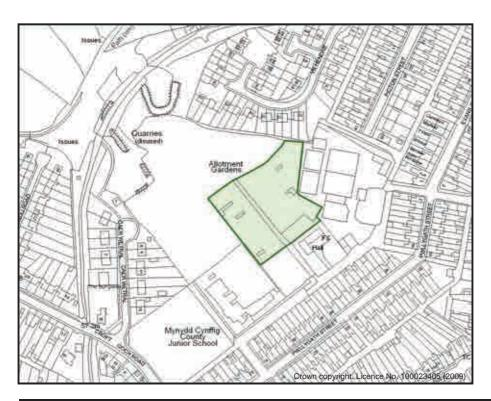




Pyle Inn Allotments

Sub Area	1	Pyle Kenfig Cornelly ID No. PK03					
Address Pyle Inn Way, Pyle, Bridgend. CF33 6DA							
Descripti	ion/Usage Vegetable Plots Status Stat				Statutory		
Grid E	² 82921	Grid N	Grid N 182611 Date visited			15/07/2009	
Area	0.529Ha	Operation	nal	Yes	Ownership	Council	

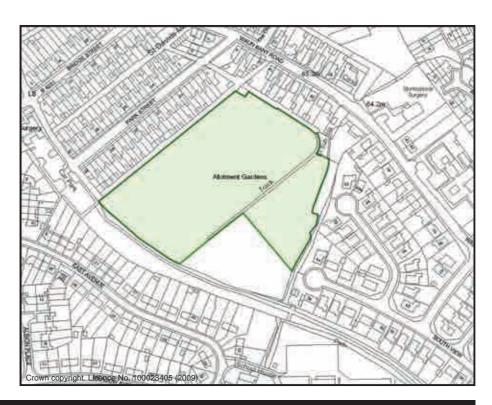




Pwllygath Allotments


ID No.		PK04 Sul		Pyle Kenf	ig Cornelly		
Address Pwllygath Street (rear of), Kenfig Hill, Bridgend. CF33 6EG							
Description/Usage			Vege	etable Plots	Status	Statutory	
Date visited	re visited 15/07/2009			² 83492	Grid N	¹83057	
Ownership		Council	Area	0.638Ha	Operation	nal Yes	

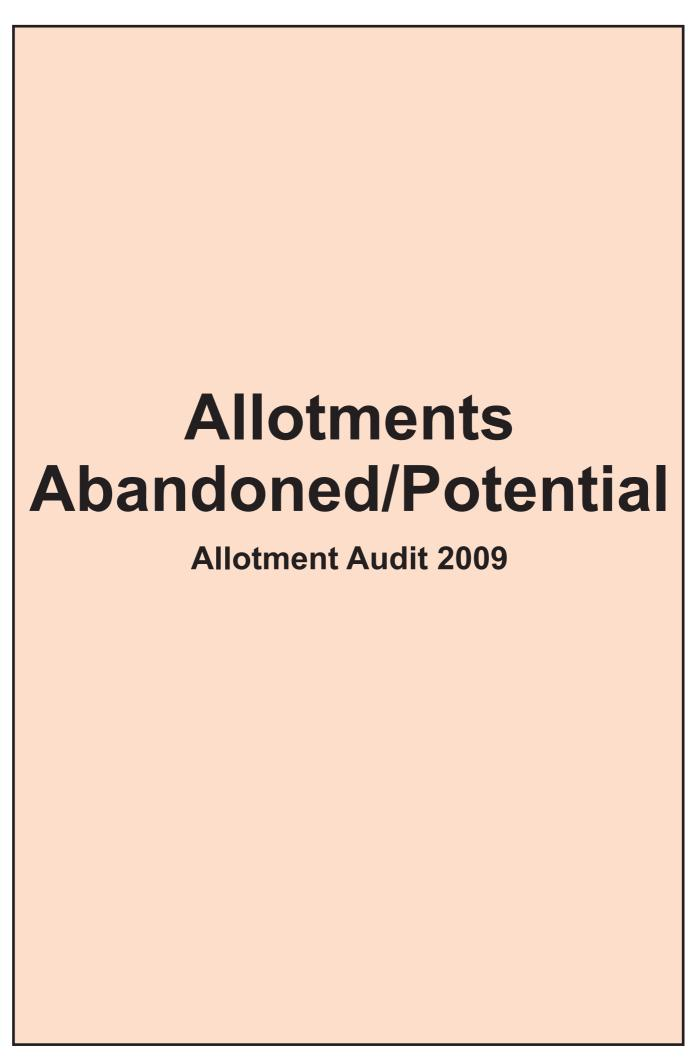


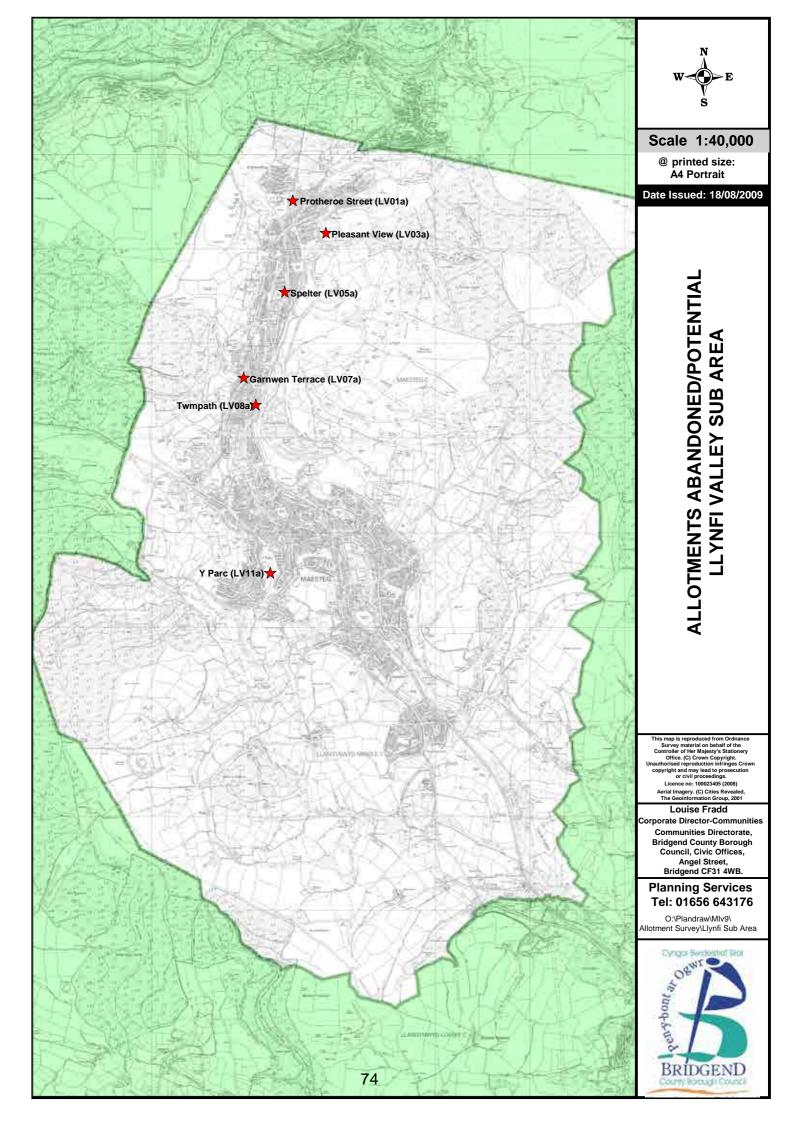


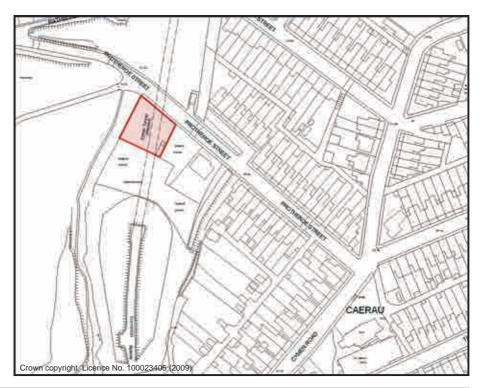
Waunbant Road Allotments

Sub Area		Pyle Kenfig Cornelly ID No. PK05						
Address		Waunbant Road, Kenfig Hill, Bridgend. CF33 6DE						
Descriptio	n/Usage	Vegetable Plots Status.				Other		
Grid E	² 83545	Grid N	182616	Dat	e visited	15/07/2009		
Area	2.098Ha	Operatio	nal Yes	Ow	nership	Private		

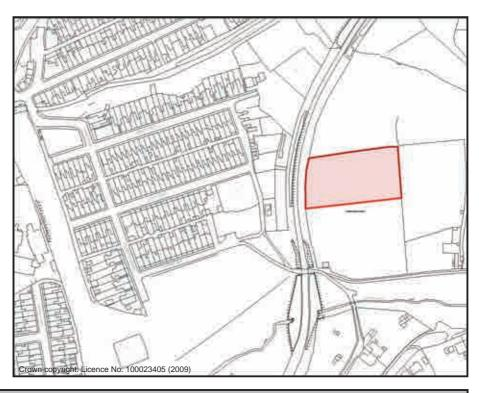








Sub Area		Llynfi Valley	Area	0.069Ha	ID No.	LV01a			
Address		Protheroe Street Allotments, Maesteg. CF34 0YN							
Description	n/Usage	P	otential	Ownership		Private			



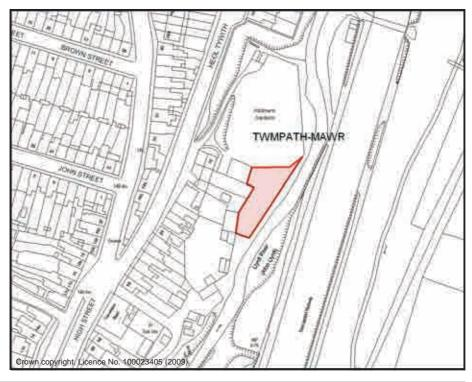
Sub Area	Llynfi Valley Area 0.467Ha ID No. LV03								
Address	Address Pleasant View Allotments, Caerau, Maesteg. CF34 0RD								
Description/Usage Abandoned Ownership Private									



ID No.	LV05a	Area	0.2	207Ha	Sub Area	Llynfi Valley		
Address		Magazine Street, Allotments, Maesteg. CF34 0TG						
Ownersh	Ownership Council			Descri	ption/Usage	Abandoned/Potential		



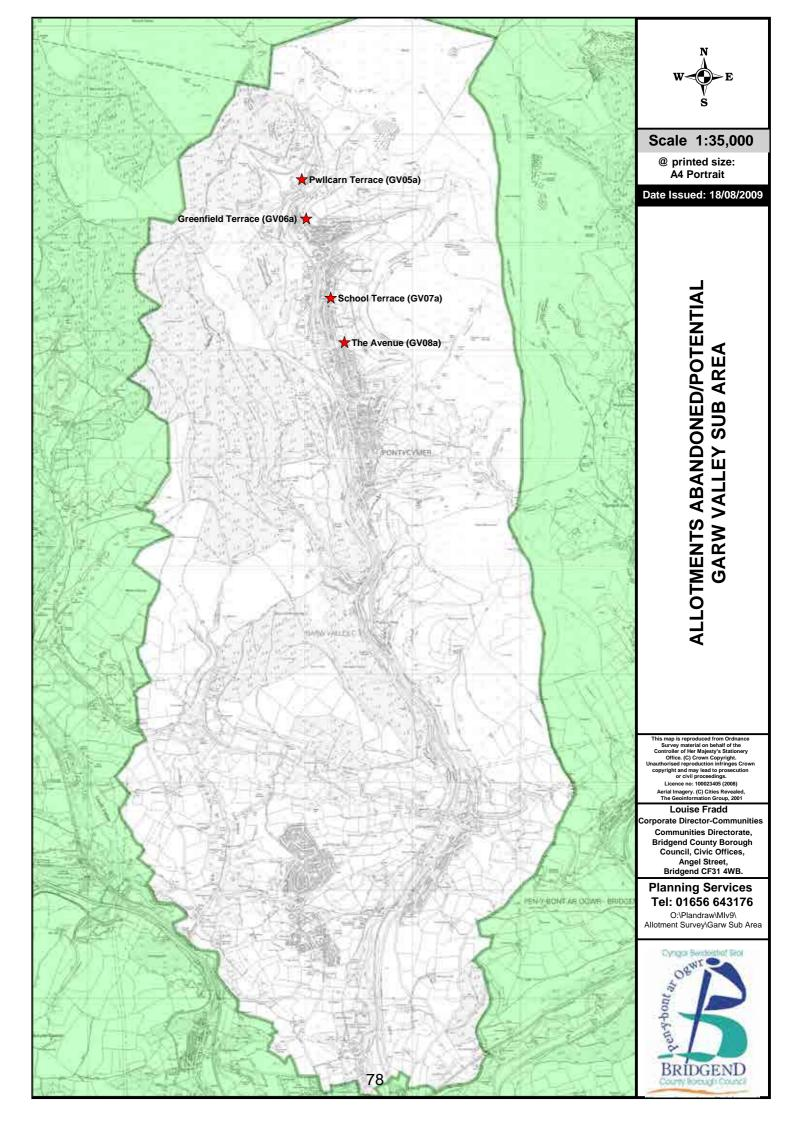
ID No.	LV07a	Area	0.031Ha	Sub Area	Llynfi Valley			
Address Garnwen Terrace Allotments, Nantyffyllon, Maesteg. CF34 0ET								
Ownership		Private	Descriptio	n/Usage	Potential			

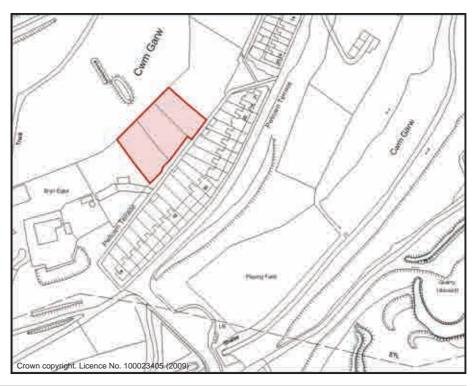


Sub Area	Llynfi Valley						
Address	Twmpath Allotments, Heol, Tywith, Maesteg. CF34 0TB						
Description	n/Usage	Abandoned/Po	otential	Ownership		Council	



Sub Area		Llynfi Valley	Area	1.572Ha	ID No.	LV11a	
Address	Y Parc Allotments, Fairfield Avenue, Maesteg. CF34 9LP						
Description	n/Usage	Abandone	d/Potential	Ownership	0	Private	

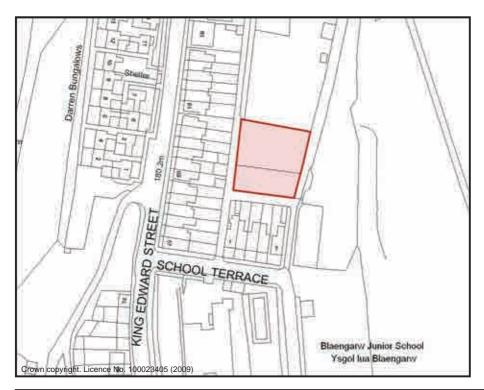




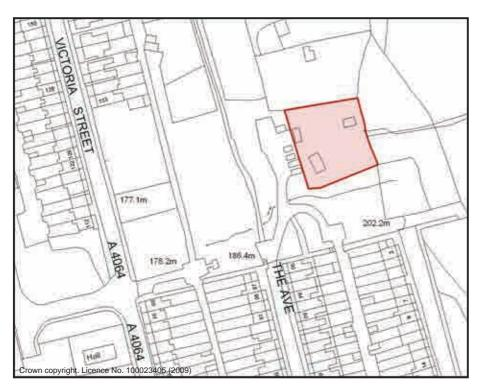
Sub Area		Garw Valley	Area	0.175Ha	ID No.	GV05a			
Address		Pwllcarn Terrace Allotments, Blaengarw. CF32 8AS							
Description	ption/Usage P			Ownership		Private			



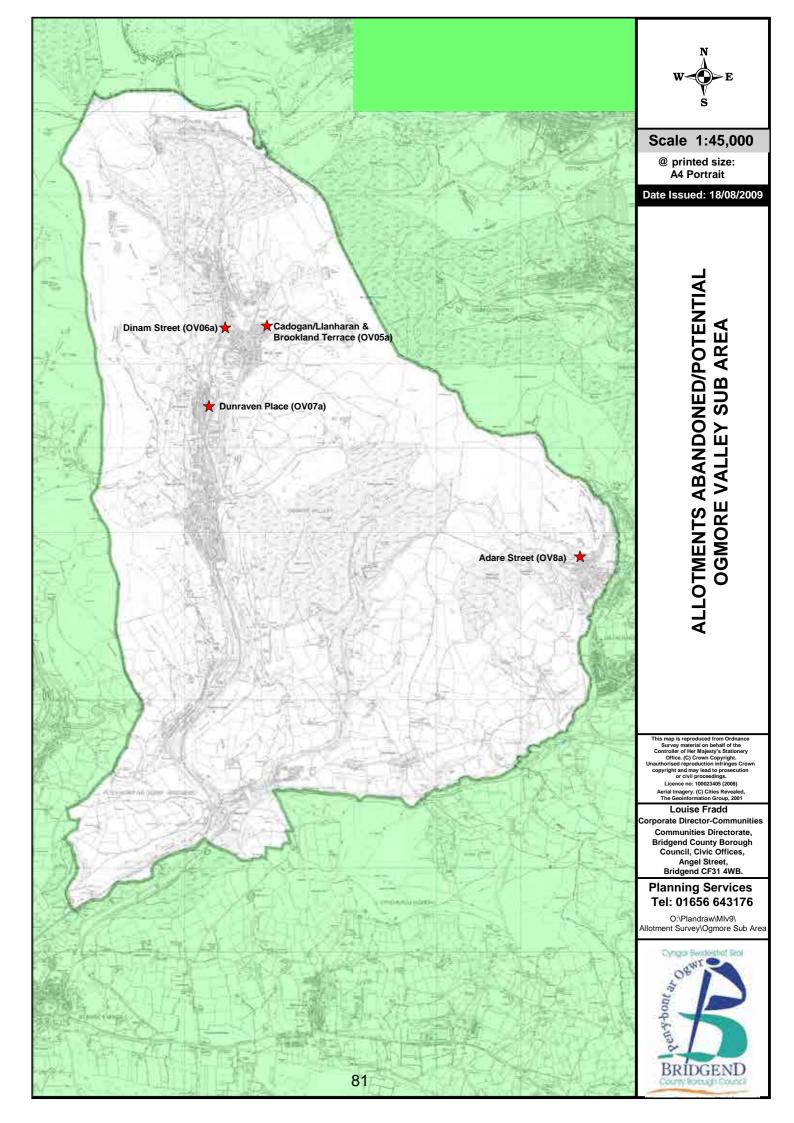
Sub Area		Garw Valley	Area	0.116Ha	ID No.	GV06a		
Address	Greenfield Terrace Allotments, Blaengarw. CF32 8AN							
Description	Description/Usage Abandone			Ownershi	р	Private		



ID No.	Gv07a	Area	0.109Ha	Sub Area	Garw Valley			
Address	Address School Terrace Allotments, Blaengarw. CF32 8NF							
Ownershi	р	Private	Descriptio	n/Usage	Abandoned/Potential			



ID No.	Gv08a	Area	0.1	34Ha	Sub Area	Ga	rw Valley
Address			The	Avenu	e Allotments	, Blaengarw. C	F32 8LS
Ownership	0	Co	uncil	Descr	ption/Usage		Potential

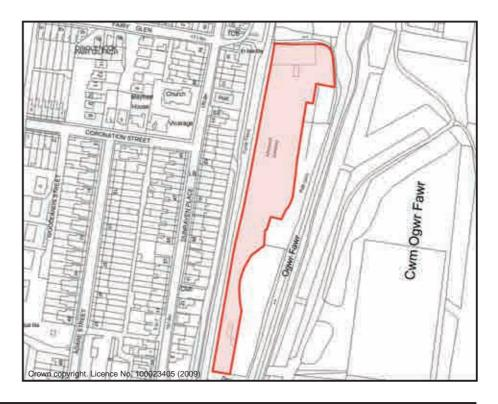




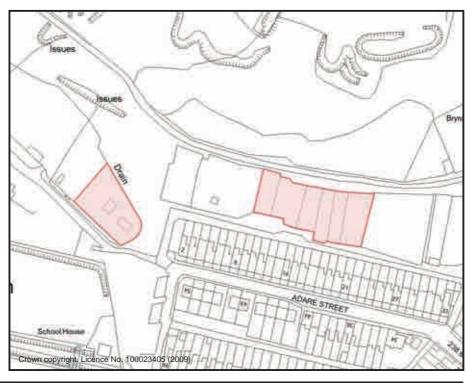
Sub Area	(Ogmore Valley	Area	0.344Ha	ID No.	Ov05a
Address Cadogan/Llanharan/Brookland Allotments, Pricetown. Cf32 7TB						
Description/Usage Al		Abandoned/P	otential	Ownership		Council



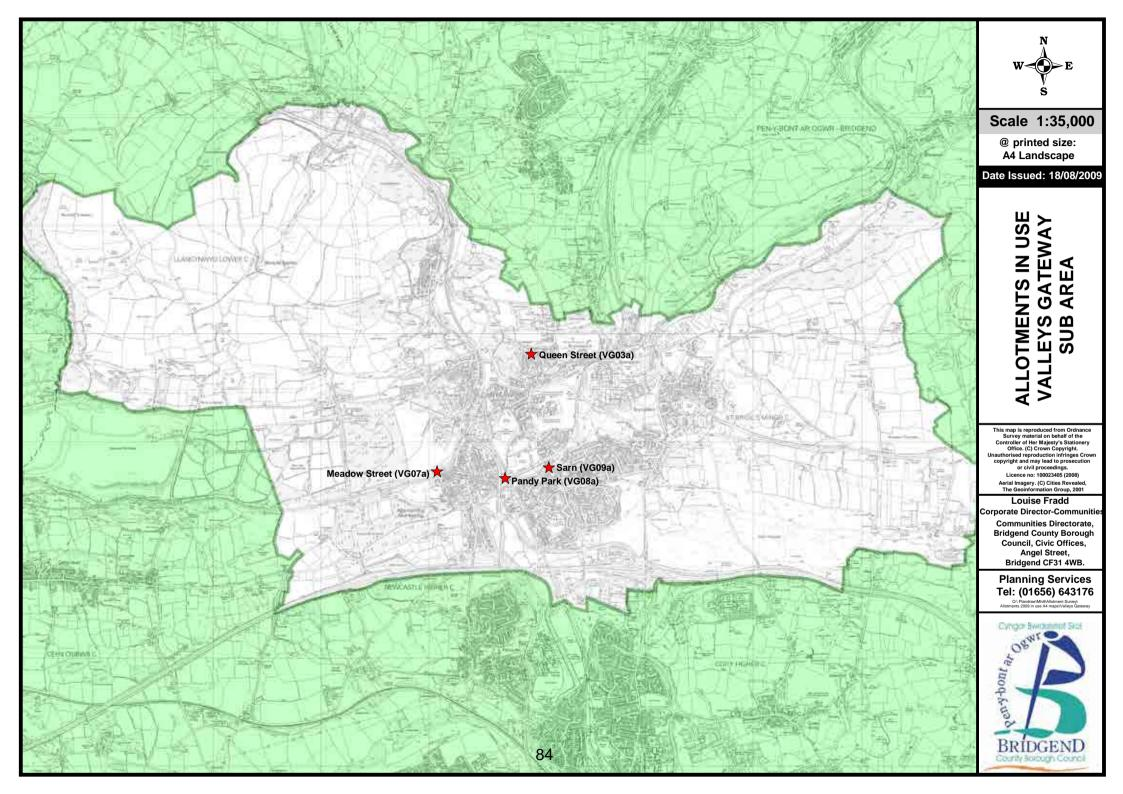
Sub Area	C	Ogmore Valley	Area	0.612Ha	ID No.	Ov06a	
Address	Dinam Street (rear of), Nantymoel, Bridgend. Cf32 7PU						
Description/Usage Abandoned/F		otential	Ownership		Council		

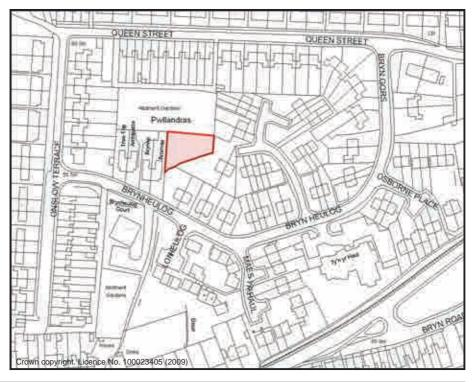


Sub Area	Ogmore Valley Area 0.807Ha ID No. Ov07							
Address	Dunraven Place (rear of), Ogmore Vale. Cf32 7ET							
Description/Usage A		Abandoned/P	otential	Ownership		Council		

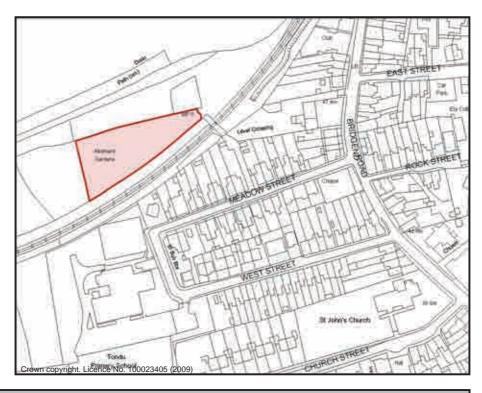


Sub Area	C	Ogmore Valley	Area	0.293Ha	ID No.	Ov08a		
Address	Adare Street, Evanstown, Gilfach Goch. Cf39 8RU							
Description/Usage Abandoned/P		otential	Ownership		Private			

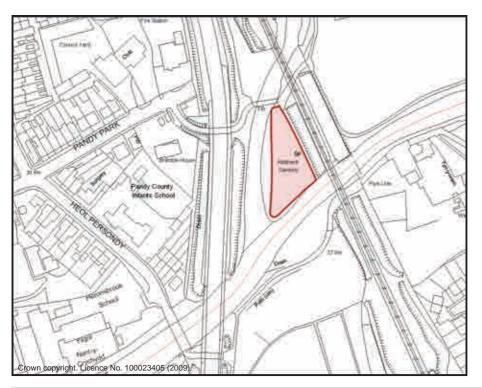




Sub Area	Valleys Gateway					VG03a	
Address	Queen Street Allotments, Brynmenyn, Bridgend. CF32 9HS						
Description/Usage		Abaı	ndoned	Ownership		Private	



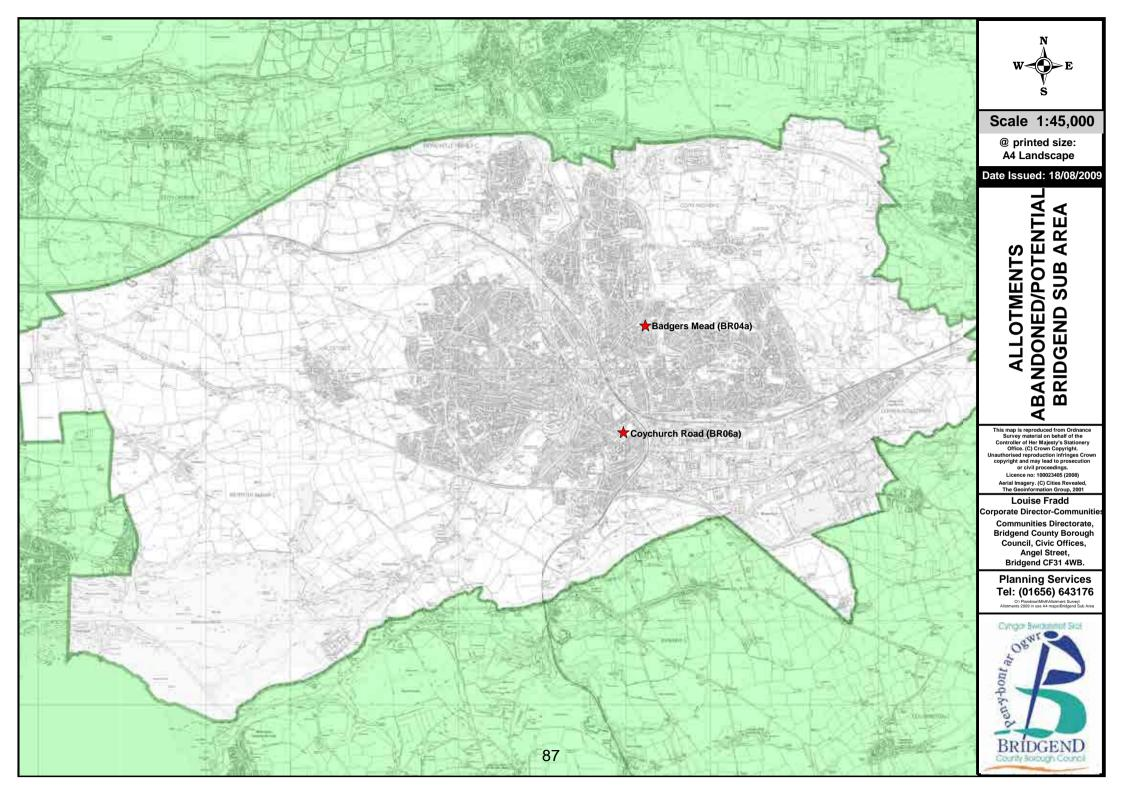
Sub Area	Valle	eys Gateway	Area	0.248Ha	ID No.	VG07a		
Address Meadow Street Allotments, Aberkenfig, Bridgend. CF32 9BE								
Description/Usage			Abandoned	Ownership)	Private		

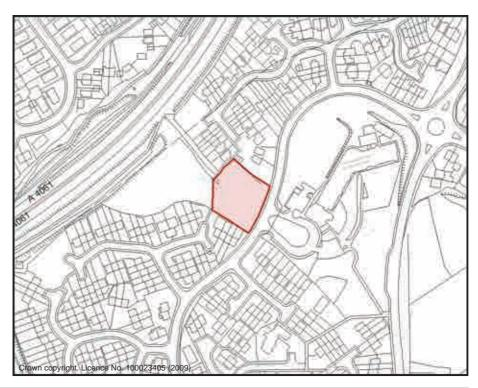


ID No.	VG08a	Area	0.	140Ha	Sub Area	Valleys Gateway	
Address	Pandy Park Allotments, Aberkenfig, Bridgend. CF32 9RE						
Ownershi	ip	Pr	ivate	Description/Usage		Abandoned	

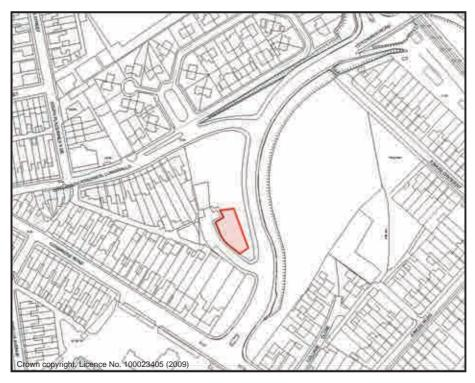


ID No. VG09a Area 0.119Ha Sub Area Valleys Gateway							
Address Sarn Allotments, Lower Llansantffraid, Sarn, Bridgend. CF32 9NW							
Ownership)	Private	Descriptio	n/Usage	Abandoned		

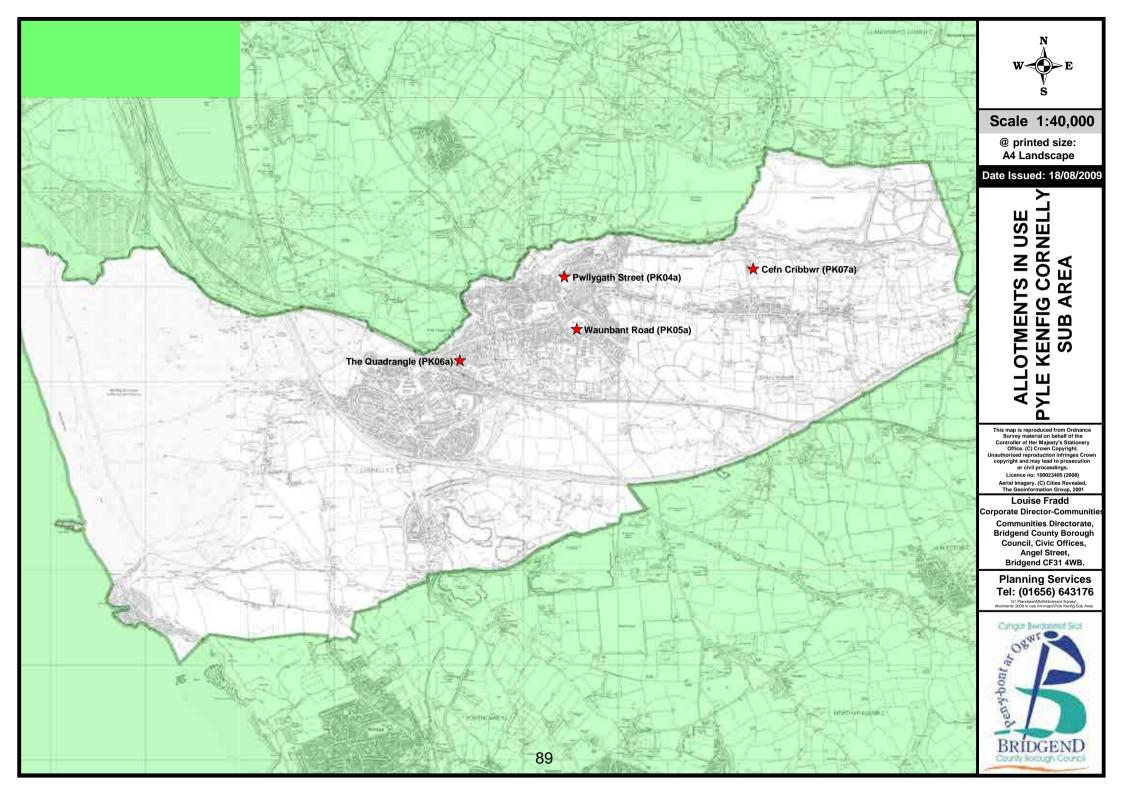


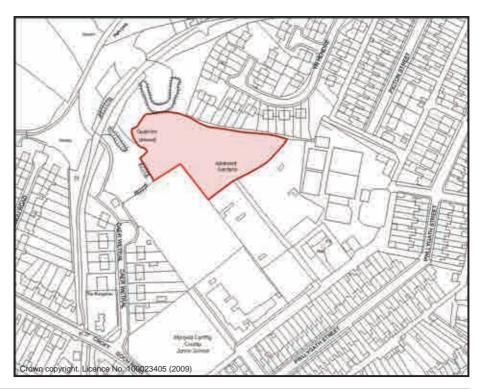


Sub Area		Bridgend	Area	0.219Ha	ID No.	BR04a	
Address	Badgers Mead Allotments, Meadow Rise, Brackla. CF31 2QR						
Description/Usage A		Abandoned/Po	otential	Ownership		Council	

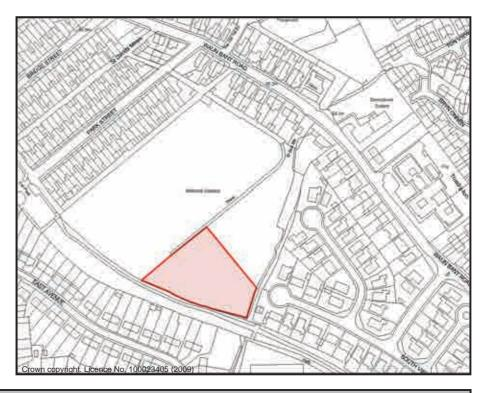


Sub Area		Bridgend	Area	0.050Ha	ID No.	BR06a	
Address	Coychurch Road Allotments, Bridgend. CF31 3AP						
Description/Usage Abandon		d/Potential	Ownership	0	Council		

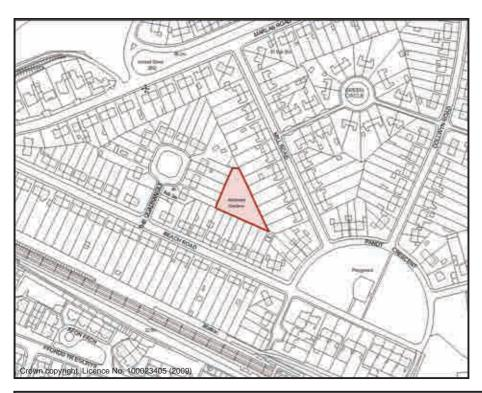




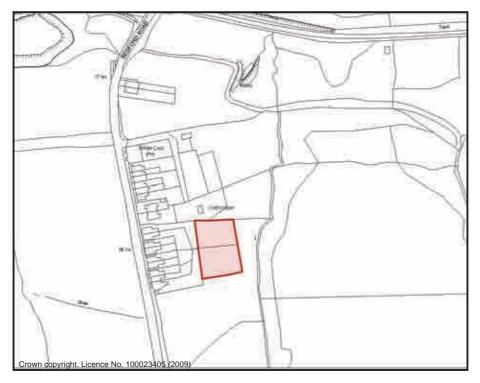
Sub Area	Pyle K	enfig Cornelly	Area	0.605Ha	ID No.	PK04a	
Address	Pwllygath Allotments, Kenfig Hill, Bridgend. CF33 6EG						
Description/Usage		Р	otential	Ownership		Council	



Sub Area	Pyle Ke	nfig Cornelly	Area	0.444Ha	ID No.	PK05a	
Address Waun Bant Allotments, Kenfig Hill, Bridgend. CF33 6DE							
Description/Usage			Potential	Ownership		Private	



ID No.	PK06a	Area	0.	120Ha	Sub Area	Pyle Kenfig Cornelly		
Address	The Quadrangle Allotments, Pyle, Bridgend. CF33 6AU							
Ownership		Pr	ivate	Description/Usage		Abandoned		



ID No.	PK07a	Area	0.185Ha	Sub Area	Pyle Kenfig Cornelly				
Address	Cefn Cribbwr Allotments, Bedford Road, Bridgend. CF32 0BW								
Ownershi	р	Private	Descriptio	n/Usage	Abandoned				

