

LDP CANDIDATE SITE DRAWING BOOKLET

ISSUE: MARCH 2021 | VERSION 02

KEY SITE FEATURES & CONSTRAINTS PLAN









PARAMETER PLANS



LAND USE



KEY

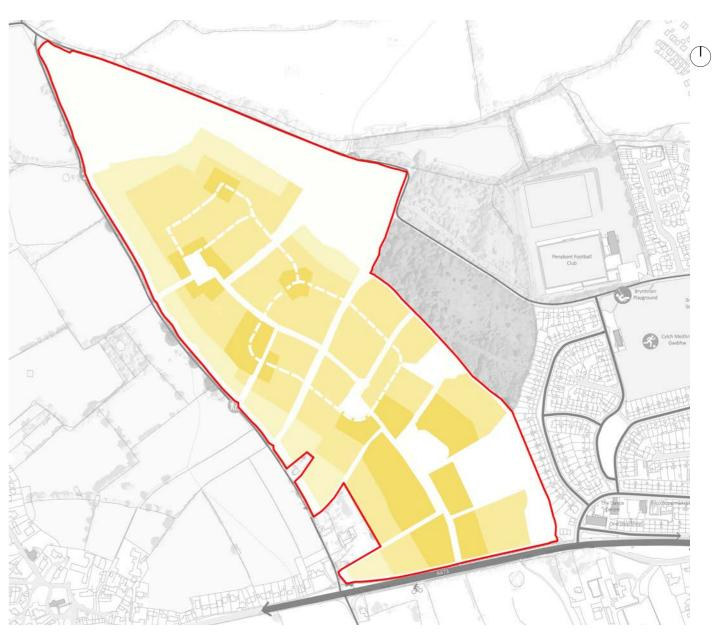
Residential: 22.46ha (Circa 850 open market & affordable homes)

Education: 1.6ha
(1.5 form entry Primary School, 45
nursery places and formal outdoor
sports)

Woodland Area / SINC: 7.82ha
(Natural/Semi natural area for nature
conservation / new wetland habitat /
SUDS / informal green space for people to
experience nature)

Formal Public Recreation & Open Space: 2.1ha (Children's play space / Informal amenity space) Green Infrastructure: 2.87ha (Green Streets, amenity green space)

DENSITY



KEY

Medium to Higher density: 7.19ha

More formal pattern of development.

Mix of 2, 2.5 and 3 storey development.

Medium Density:10.5ha
Less formal pattern of development.
Typically 2 storey development with occasional
2.5 storey/3storey focal building development.

Medium to Lower Density: 4.77ha
Informal pattern of development towards the outer edge
of the development. Typically 2 storey development.

PARAMETER PLANS



GREEN INFRASTRUCTURE



KEY



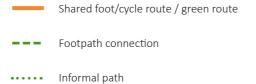
- 1. Southern Park
- 2. Community Green
- 3. Corner Park
- 4. Eastern Park
- 5. Community Grow Garden
- 6. Western Linear Park / Parc Llangewydd Trail
- Woodland Area / SINC / SUDS
- Multifunctional Green Infrastructure
- Formal Equipped Area of Play (LEAP and LAP)



- Local Landscape Area of Play (LLAP)
- Trim Trail Adventure Play Zone

Trim Trail / Activity station

- Existing trees / hedgerows retained where possible
- Primary formal sports provision
- 'Parc Llangewydd Trail' (Bridgend Circular Walk) / re-aligned PROW footpath



Bus stop located along ATR / Green

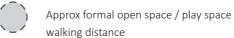
Primary and Secondary Green Streets
/ SUDS / Avenue Planting

Green Street / SUDS network

APPROXIMATE OPEN SPACE WALKING DISTANCES



ΕY

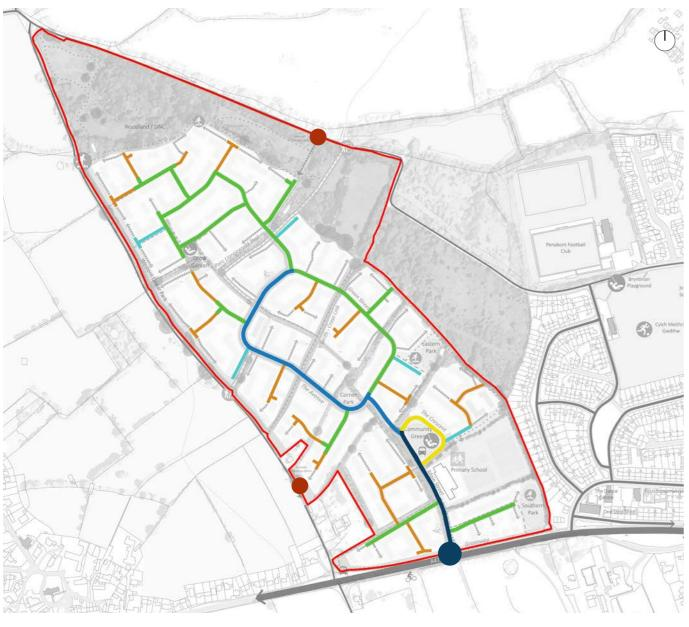


→ Approx walking distance (metres from centre of activity zone to dwellings)

PARAMETER PLANS



STREET HIERARCHY



KEY



Potential emergency access point

Main Street (Primary street accommodating buses, shared foot/cycle path, swales, street planting)

The Avenue (Primary Street accommodating shared foot/cycle path, swales, street planting)

The Crescent (Secondary Street accommodating bus loop, swales, street planting)

Green Street (Secondary Street accommodating swales, street planting, on carriageway cycling)

Inner Street (Tertiary Street, on carriageway cycling)

Community Street (Shared Street, link to POS / School)

Lane / Private Drive (Shared Street)

Car Parking Strategy: on plot/on street/ within courtyards, unallocated on street visitor parking

ACTIVE TRAVEL ROUTES





PARAMETER PLANS



CHARACTER & PLACE



BUILT FORM & KEY FRONTAGES

Outward facing edge



PARAMETER PLANS

k

INDICATIVE PHASING PLAN



Indicative Development Phase

Phase 1- Southern Fringe and Community Heart

Phase 2 – The Hedgerows to Y Berth

Phase 3 – The Hedgerows north of Y Berth

Phase 4 – Woodland Edge



Community Cross Links

The existing dual hedgerow feature traversing the site will be ratified as an informal walking trail - Y Berth/ The Hedgerows. Openings in the route will ensure a safe, attractive and convenient trail experience.

The existing Public Right of Way through the site will be realigned along retained hedgerows and areas of open space to provide a more naturalistic and accessible connection. The Parc Llangewydd Trail (PROW) will connect the site to the wider Bridgend Circular Route. Opening along the route will provide space for 'natural' play stations forming part of the wider Trim/Play





Natural Edges

Western Linear Park will provide a natural, soft buffer to the outer edges of the site. The existing green hedgerows and trees along the lane will be retained and form the edge of a new natural park. A Trim/ Play trail could be provided along the length of the linear park with equipped/ natural 'stations' providing opportunity for exercise and imaginative play.

The Woodland to the north/north-east is identified as a SINC, protected because of its nature conservation value, will be celebrated as a multifunctional 'green and blue' asset. Opportunities to create wetland areas in existing glades will extend the habitat and provide space for SUDs. Opportunities to provide controlled access, via an informal trail(s) of crushed stone path/ mown grass, will allow people to enjoy and appreciate nature without harming the sensitive environment. Allocating provision for allotments could also be considered.



A network of attractively landscaped Green

Green Streets & Amenity Space

Streets and Spaces provided across the development will accommodate and link the essential green infrastructure for the site. Landscaped SUDS features will be integrated to manage surface water and create an aesthetically pleasing area to travel through. Other 'green elements' including generous gardens, hedges, trees, street trees and planting will provide further amenity space and help increase habitat and biodiversity.









Natural Parks

Southern Park, Eastern Park and Corner Park will form a collection of softer areas of open space. The design of these spaces will incorporate unequipped natural spaces that encourage imaginative play, accommodate SUDS and support biodiversity.



Formal Outdoor Sport Provision

Parc Llangewydd Primary School will play a much wider and multi-functional role in the community through addressing both the broad range of educational needs of children and young people during traditional school opening hours and also acting as community-based learning and recreational environments, especially during out-ofschool hours and school holidays. A range of formal active recreational uses will be

provided on site, such as pitches, green courts and formal trim trails which could be made available to the wider community.

Bryntirion Playing Fields, Penybont Football Club and Cylch Meithrin

Gwdihwed Community Centre are located to the north-east of the development, providing large outdoor areas of space and a play park for the wider community



Community Green and a Grow Garden area will be located along the primary and secondary street network, well served by a designated walking and cycling paths. They will form the main 'civic' spaces to the development. The design of these space will incorporate both active and guiet areas and accommodate a wide range of activities, including formal equipped play areas and SUDS features integrated in a naturalistic way.





