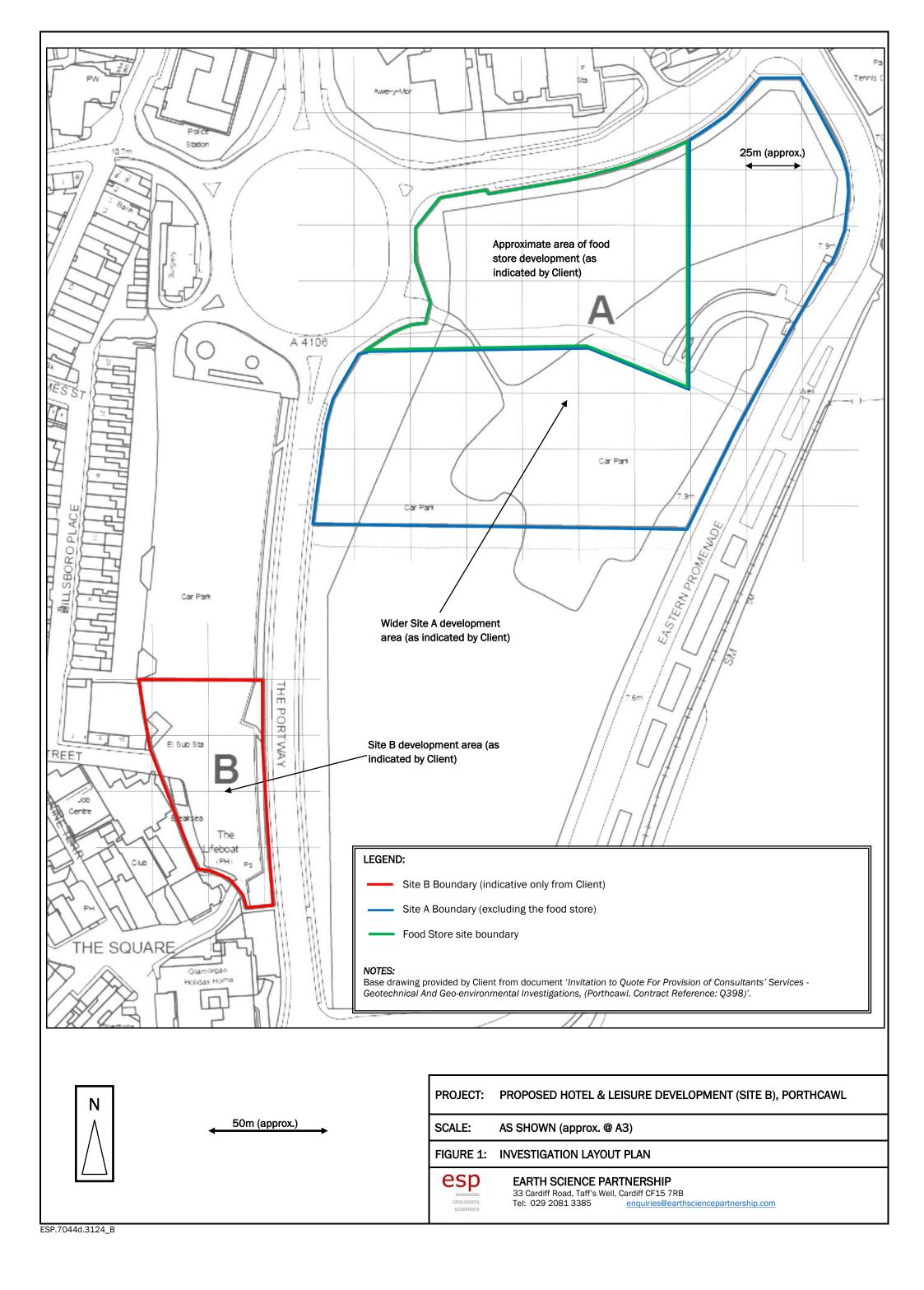
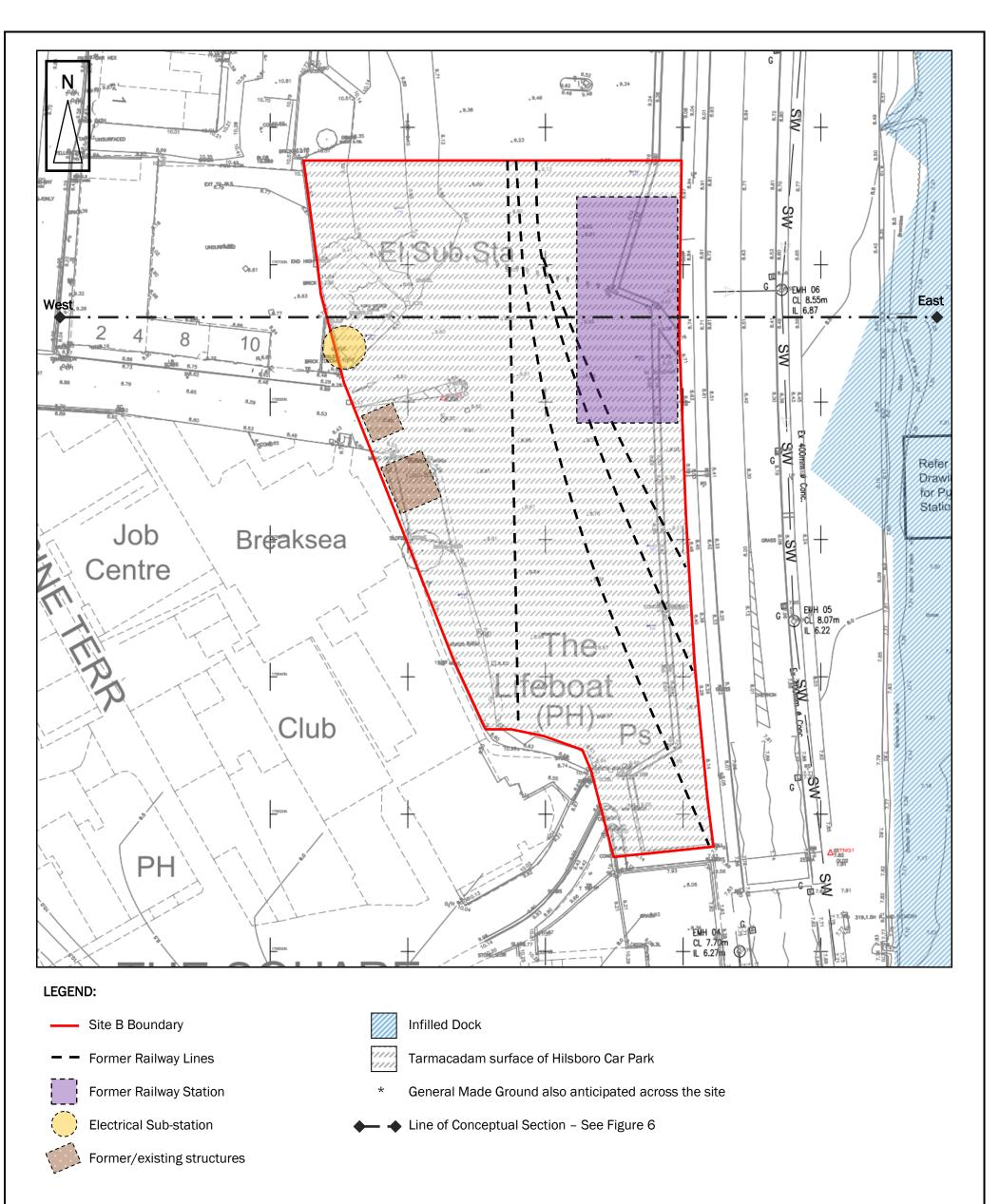
Figures





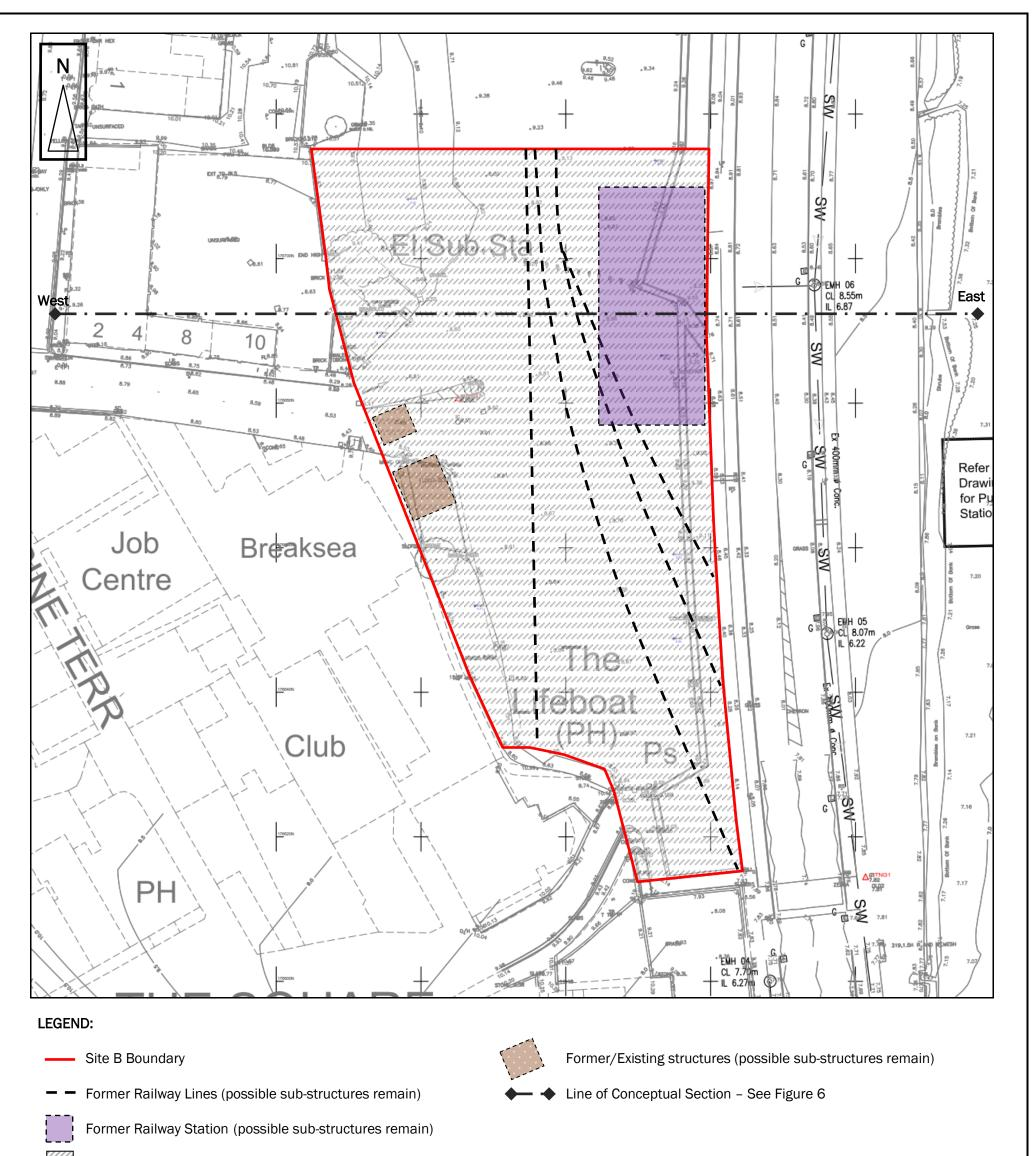
NOTES:

Base drawing from topographical survey undertaken by Dwr Cymru Welsh Water (presented in Appendix R)

All positions approximate, interpolated from available information

Print in colour for clarity.

PROJECT:	PROPOSED HOTEL & LEISURE DEVELOPMENT (SITE B), PORTHCAWL
SCALE:	1:500 (approx. at A3)
FIGURE 2:	POTENTIAL HISTORICAL CONTAMINATION SOURCE PLAN
ENGINEERS GEOLOGISTS SCIENTISTS	EARTH SCIENCE PARTNERSHIP 33 Cardiff Road, Taff's Well, Cardiff CF15 7RB Tel: 029 2081 3385 enquiries@earthsciencepartnership.com



Made Ground/Blown Sand/Limestone Bedrock: risk of compressible ground/running sands/limestone solution



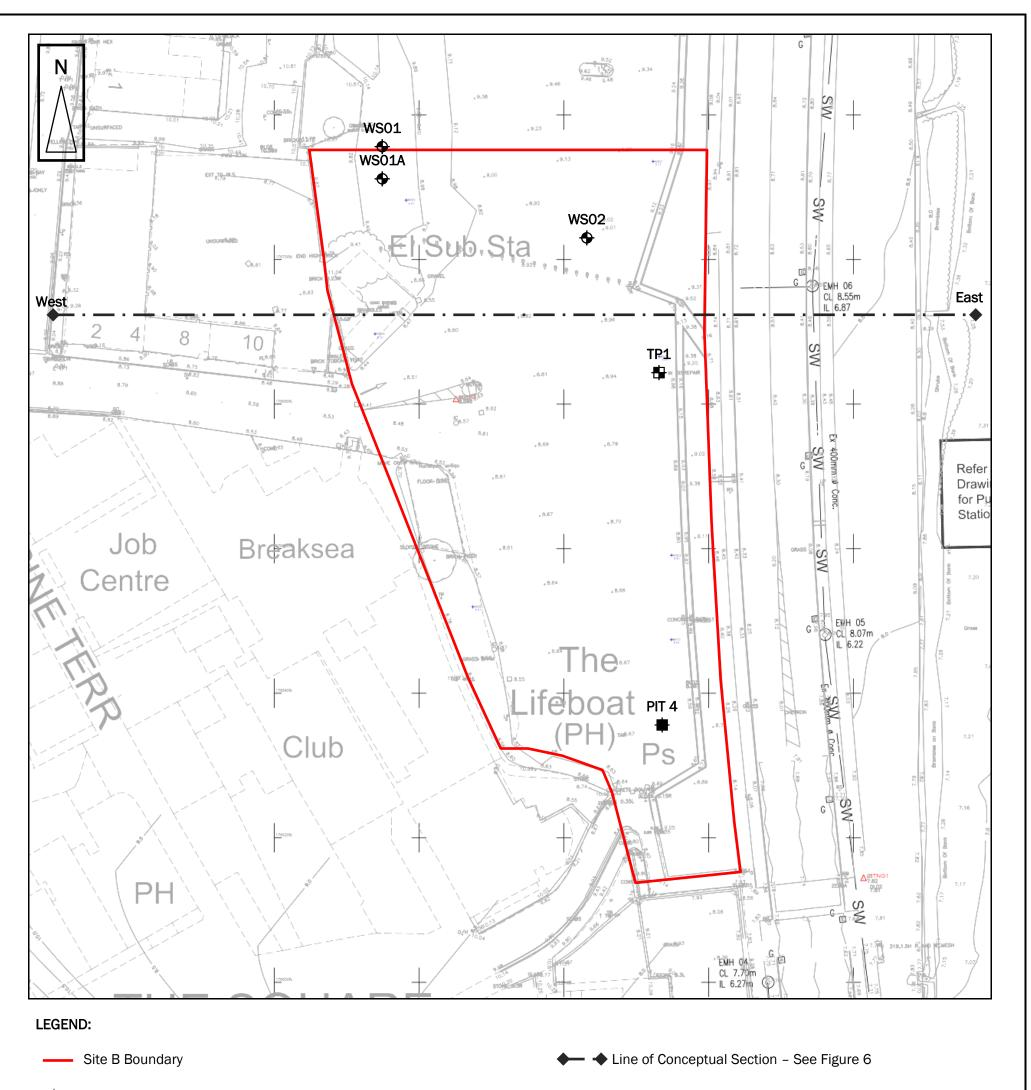
NOTES:

Base drawing from topographical survey undertaken by Dwr Cymru Welsh Water (presented in Appendix R

All positions approximate, interpolated from available information

Print in colour for clarity.

PROJECT:	PROPOSED HOTEL & LEISURE DEVELOPMENT (SITE B), PORTHCAWL
SCALE:	1:500 (approx. at A3)
FIGURE 3:	POTENTIAL GEOTECHNICAL HAZARDS PLAN
ENGINEERS GEOLOGISTS SCIENTISTS	EARTH SCIENCE PARTNERSHIP 33 Cardiff Road, Taff's Well, Cardiff CF15 7RB Tel: 029 2081 3385 enquiries@earthsciencepartnership.com



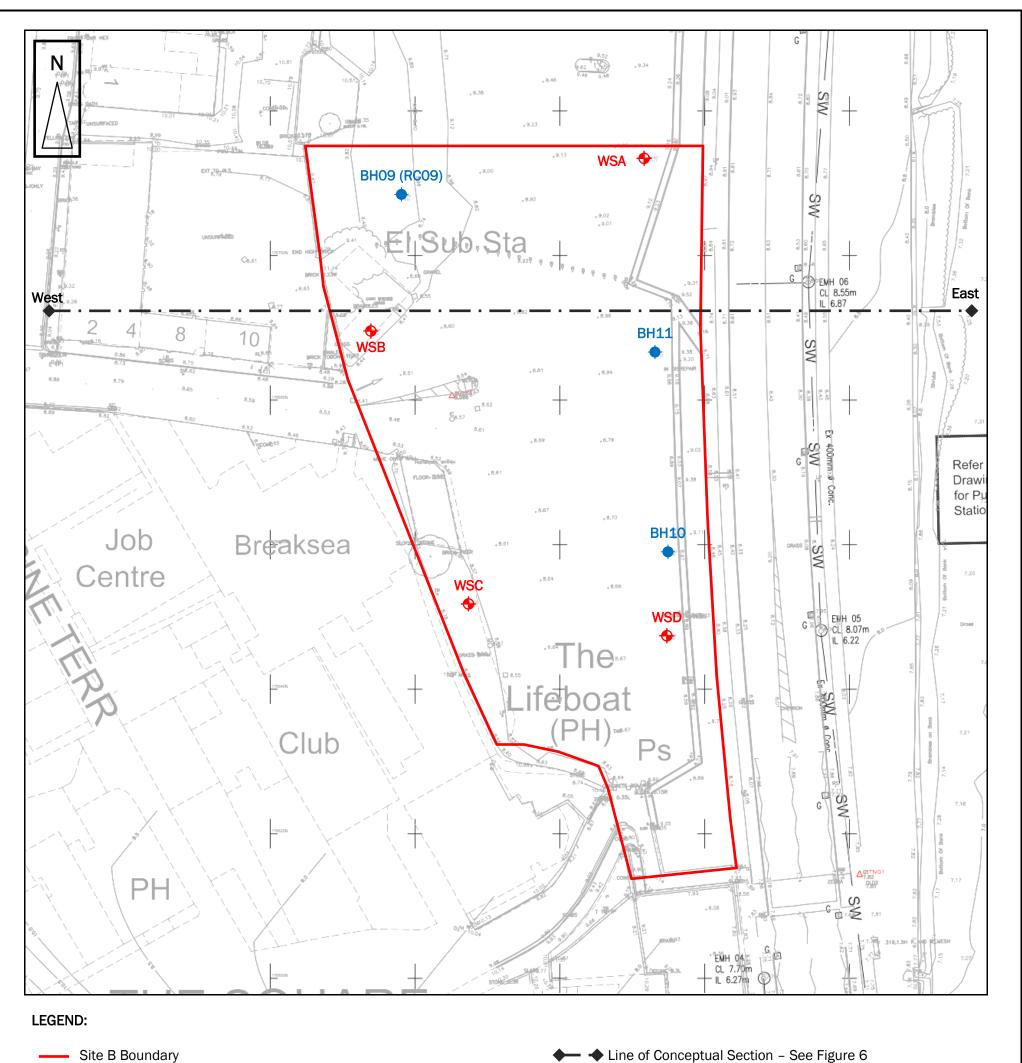
- Bridgend County Borough Council Trial Pit Position (BCBC, 2008)
- Delta Simmons Windowless Sample Borehole Position (DS, 2011)
- Quantum Geotechnical Trial Pit Position (QG, 2013)

NOTES:

Base drawing from topographical survey undertaken by Dwr Cymru Welsh Water (presented in Appendix R).

Print in colour for clarity.

PROJECT:	PROPOSED HOTEL & LEISURE DEVELOPMENT (SITE B), PORTHCAWL
SCALE:	1:500 (approx. at A3)
FIGURE 4:	PREVIOUS INVESTIGATION POINT PLAN
ENGINEERS GEOLOGISTS SCIENTISTS	EARTH SCIENCE PARTNERSHIP 33 Cardiff Road, Taff's Well, Cardiff CF15 7RB Tel: 029 2081 3385 enquiries@earthsciencepartnership.com



Site B Boundary

- Windowless Sample Drill Hole Position Ð
- Light Cable Percussion Borehole Position

NOTES:

Base drawing from topographical survey undertaken by Dwr Cymru Welsh Water (presented in Appendix R).

All positions based on survey undertake by Davies Surveys

Print in colour for clarity.

PROJECT:	PROPOSED HOTEL & LEISURE DEVELOPMENT (SITE B), PORTHCAWL
SCALE:	1:500 (approx. at A3)
FIGURE 5:	INVESTIGATION POINT PLAN
ENGINEERS GEOLOGISTS SCIENTISTS	EARTH SCIENCE PARTNERSHIP 33 Cardiff Road, Taff's Well, Cardiff CF15 7RB Tel: 029 2081 3385 enquiries@earthsciencepartnership.com

